

Sugarloaf Peak Open Space Easements



Washoe County Open Space and Regional Parks Commission

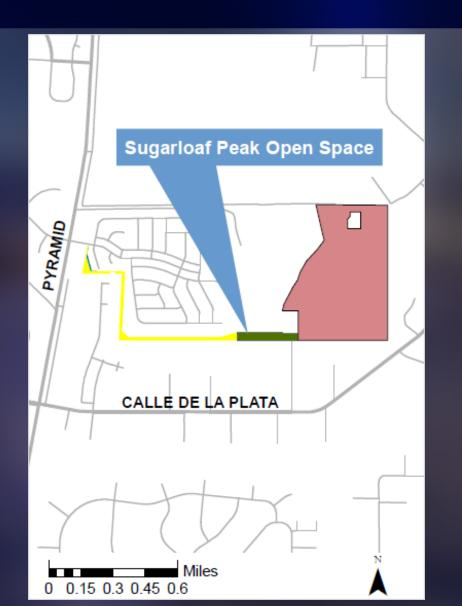
January 4, 2022

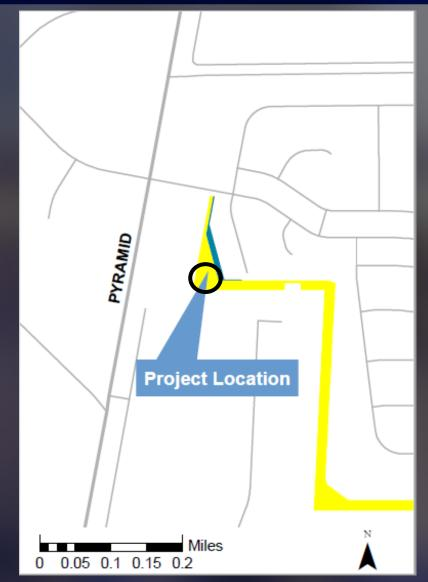






Location





- Consent to Use Agreement
- Exploratory Well Easement: ±4 square feet
- Conditional Permanent Production Well and Wellhouse Easement: ±10,000 square feet
- Temporary Construction Easement: ±22,415 square feet
- Purpose: A new production well is needed for the community's water supply



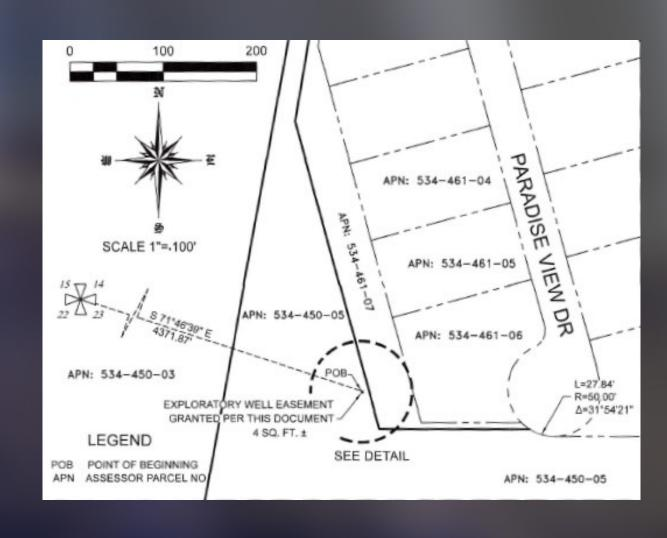
Consent to Use Agreement

- Sugarloaf Peak Open Space parcels were granted to Washoe County in 2007.
- "...conveyance is given expressly upon the condition that the Property shall be designated by the Grantee, in perpetuity, as a public trail and open space area for the benefit of the general public..."
- Syncon Homes, manager and trustee of the company that granted Sugarloaf Peak OS to Washoe County, signed the Consent to Use Agreement stating that there is no conflict between the proposal and the deed restriction.



Exploratory Well Easement

- Easement: ±4 square feet
- Well: 6" in diameter
- Well pad: 18" in diameter
- Installed 600 800 ft deep
- Well casing: 2-3' above ground
- Initially used for testing to determine whether the site is a good location for a production well
- Ongoing water quality monitoring





Conditional Water Facilities and Temporary Construction Easements

- Only granted if results from the exploratory well testing indicate that the site is favorable for a production well
- Water Facilities Easement: ±10,000 square feet
- Production well and wellhouse
- Temporary Construction
 Easement: ±22,415 square feet
- Appraised value of \$3,450.00



Alternatives

- West side of Pyramid Hwy: High production rates, but unsuitable water quality.
- Spanish Springs Airport: May be impacted by nitrate over time.
- East of proposed location: Not acceptable geologically and may impact domestic wells.
- South of proposed location: Too close to domestic wells and potentially high in nitrate.
- Proposed location: TMWA already has a well nearby with good water quality, suitable distance from domestic wells, close to existing infrastructure, sufficient access to the parcel and wouldn't impact the Sugarloaf Trail.



Impacts and Mitigation

- Trail would not be impacted.
- Exploratory well: 3-4 weeks to drill, develop and test.
- Production well: 3-4 weeks to drill, develop and test.
- Wellhouse and piping would be designed after the production well is tested. This is expected to take place sometime in early summer of 2022.
- Revegetation of the undeveloped, disturbed portions of the site would be required in conformance with an approved Revegetation Plan.

