Washoe County Development Application

Your entire application is a public record. If you have a concern about releasing personal information, please contact Planning and Building staff at 775.328.6100.

Project Information	S	staff Assigned Case No.:		
Project Name: Dales Lane Sewer Lift Station				
Project Proposed sanit Description: description.	ary sewer lift stat	ion. See attached detailed	project	
Project Address:4890 Callahan Ranch Trail, Washoe County NV 89511				
Project Area (acres or square feet): +/- 5,244 sq. ft. (portion of 41.937 acre parcel)				
Project Location (with point of reference to major cross streets AND area locator):				
The project site is generally southwest of the intersection of Callahan Road and Dales La			and Dales Lane,	
Assessor's Parcel No.(s):	Parcel Acreage:	Assessor's Parcel No.(s):	Parcel Acreage:	
148-130-04	41.937			
*The project area is a portion of the parcel				
Indicate any previous Washo Case No.(s).	e County approval	s associated with this applicat	tion:	
	ormation (attach	additional sheets if necess	sary)	
Property Owner:		Professional Consultant:		
Name: Gateway Company, L.C.		Name: Manhard Consulting		
Address: 2801 Woodside St.		Address:241 Ridge Street, Sui	ite #400	
Dallas TX	Zip: 75204	Reno, NV	Zip: 89501	
Phone: Fax:		Phone: 775-321-6538	Fax:	
Email:		Email:kdowns@manhard.com		
Cell:	Other:	Cell:	Other:	
Contact Person: Paul Tanguay		Contact Person:Karen Downs		
Applicant/Developer:		Other Persons to be Contacted:		
Name: QS LLC		Name:		
Address: 4785 Caughlin Parkway		Address:		
Reno, NV	Zip: 89519		Zip:	
Phone: 775-233-9233 Fax:		Phone:	Fax:	
Email: ptanguay@fritzduda.com		Email:		
Cell:	Other:	Cell:	Other:	
Contact Person: Paul Tanguay		Contact Person:		
	For Office	Use Only		
Date Received:	Initial:	Planning Area:		
County Commission District:		Master Plan Designation(s):		
CAB(s):		Regulatory Zoning(s):		

See Sheet #2

Washoe County Development Application

Your entire application is a public record. If you have a concern about releasing personal information, please contact Planning and Building staff at 775.328.6100.

Project Information	S	staff Assigned Case No.:		
Project Name: Dales Lane Sewer Lift Station				
Project Proposed sanit Description: description	ion. See attached detailed	project		
Project Address: 4890 Callahan Ranch Trail, Washoe County NV 89511				
Project Area (acres or square feet): +/- 5,244 sq. ft. (portion of 41.937 acre parcel)				
Project Location (with point of reference to major cross streets AND area locator):				
The project site is generally southwest of the intersection of Callahan Road and Dales Lan			d and Dales Lane.	
Assessor's Parcel No.(s):	Parcel Acreage:	Assessor's Parcel No.(s);	Parcel Acreage:	
148-130-04	41.937			
*The project area is a portion of the parcel				
Indicate any previous Washo Case No.(s).	e County approval	s associated with this applicat	tion:	
	ormation (attach	additional sheets if necess	sary)	
Property Owner:		Professional Consultant:		
Name: QS LLC		Name: Manhard Consulting		
Address: 4785 Caughlin Parkwa	ıy	Address:241 Ridge Street, Sui	ite #400	
Reno, NV	Zip: 89519	Reno, NV	Zip: 89501	
Phone: 775-233-9233	Fax:	Phone: 775-321-6538	Fax:	
Email: ptanguay@fritzduda.com	14	Email:kdowns@manhard.com		
Cell:	Other:	Cell:	Other:	
Contact Person: Paul Tanguay		Contact Person: Karen Downs		
Applicant/Developer:		Other Persons to be Contacted:		
Name: QS LLC		Name:		
Address: 4785 Caughlin Parkway		Address:		
Reno, NV	Zip: 89519		Zip:	
Phone: 775-233-9233	Fax:	Phone:	Fax:	
Email: ptanguay@fritzduda.com		Email:		
Cell:	Other:	Cell:	Other:	
Contact Person: Paul Tanguay		Contact Person:		
	For Office	Use Only		
Date Received:	Initial:	Planning Area:		
County Commission District:		Master Plan Designation(s):		
CAB(s):		Regulatory Zoning(s):		

See Sheet #1

Special Use Permit Application Supplemental Information (All required information may be separately attached)

1.	What is the project being requested?
2.	Provide a site plan with all existing and proposed structures (e.g. new structures, roadway improvements, utilities, sanitation, water supply, drainage, parking, signs, etc.)
3.	What is the intended phasing schedule for the construction and completion of the project?
4.	What physical characteristics of your location and/or premises are especially suited to deal with the impacts and the intensity of your proposed use?
5.	What are the anticipated beneficial aspects or affects your project will have on adjacent properties and the community?
6.	What are the anticipated negative impacts or affect your project will have on adjacent properties? How will you mitigate these impacts?
7.	Provide specific information on landscaping, parking, type of signs and lighting, and all other code requirements pertinent to the type of use being purposed. Show and indicate these requirements on submitted drawings with the application.

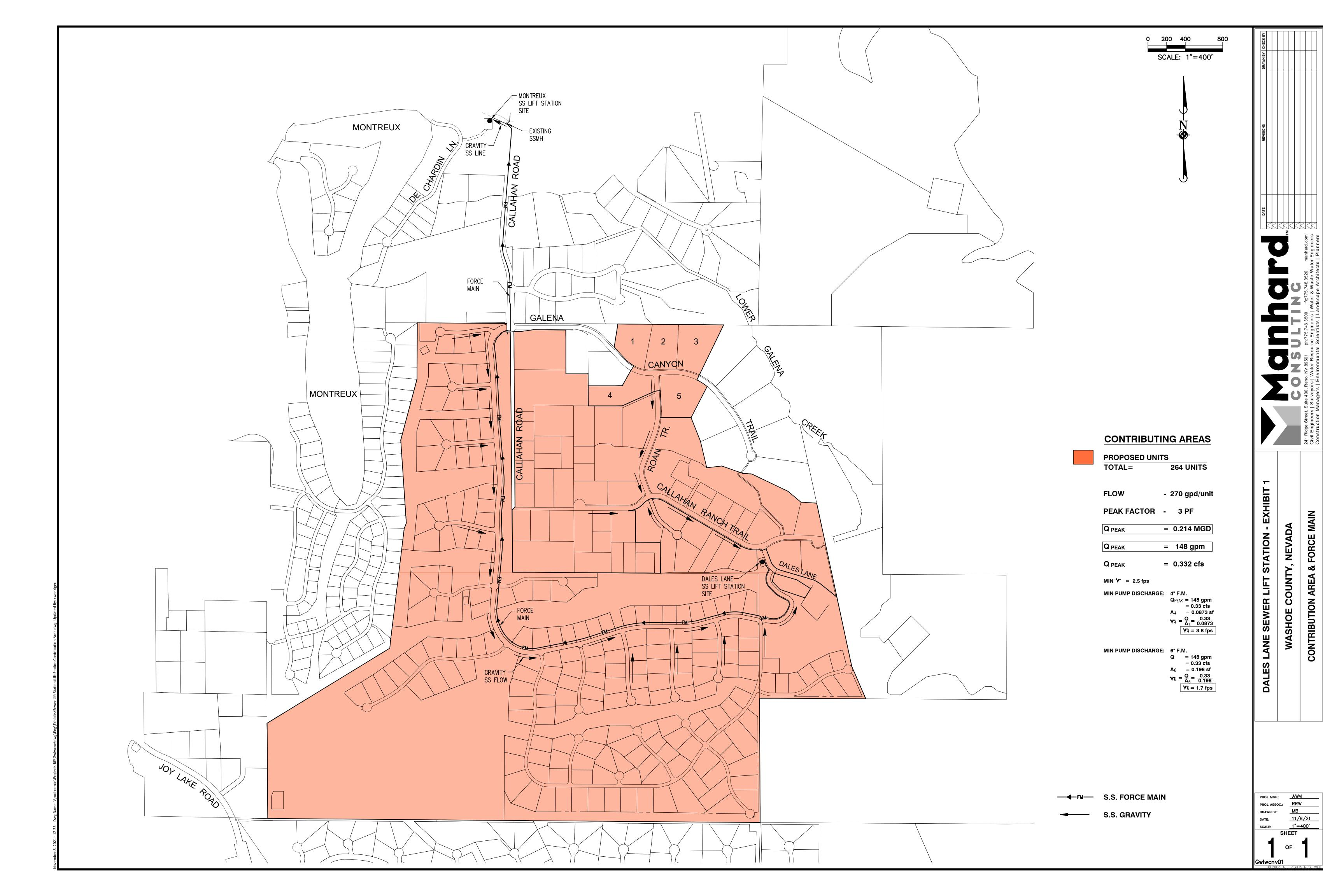
	☐ Yes				No	
	Utilities:					
	a. Sewer Service					
	b. Electrical Service					
	c. Telephone Service					
	d. LPG or Natural Gas	Service				
	e. Solid Waste Disposa	al Service				
	f. Cable Television Se	rvice				
	g. Water Service					
	h. Permit # i. Certificate #				acre-feet per year acre-feet per year	
						er and Sewer Resourd Please indicate the typ
	and quantity of water rig	<u>, </u>			•	
	i. Certificate #				acre-reer per year	
	i Surface Claim #				acre-feet ner vear	
7	j. Surface Claim # k. Other # Fitle of those rights (as	s filed with	the Stat	te Engin	acre-feet per year acre-feet per year eer in the Division of	Water Resources of th
	k. Other #				acre-feet per year eer in the Division of	Water Resources of the
	k. Other # Title of those rights (as	ition and Na	atural Res	sources).	acre-feet per year eer in the Division of	Water Resources of the
	k. Other # Title of those rights (as Department of Conserva	ition and Na	atural Res	sources).	acre-feet per year eer in the Division of	Water Resources of th
	k. Other # Title of those rights (as Department of Conserval) Community Services (pr	ition and Na	atural Res	sources).	acre-feet per year eer in the Division of	Water Resources of the
	k. Other # Title of those rights (as Department of Conserval Community Services (procestal)	ition and Na	atural Res	sources).	acre-feet per year eer in the Division of	Water Resources of the
	k. Other # Title of those rights (as Department of Conserval) Community Services (promote a. Fire Station b. Health Care Facility	ition and Na	atural Res	sources).	acre-feet per year eer in the Division of	Water Resources of the
	k. Other # Title of those rights (as Department of Conserval Community Services (procease as Fire Station b. Health Care Facility c. Elementary School	ition and Na	atural Res	sources).	acre-feet per year eer in the Division of	Water Resources of the
	k. Other # Title of those rights (as Department of Conserval Community Services (procedure) a. Fire Station b. Health Care Facility c. Elementary School d. Middle School	ition and Na	atural Res	sources).	acre-feet per year eer in the Division of	Water Resources of the
	k. Other # Title of those rights (as Department of Conserval Community Services (procedure) a. Fire Station b. Health Care Facility c. Elementary School d. Middle School e. High School	ition and Na	atural Res	sources).	acre-feet per year eer in the Division of	Water Resources of the

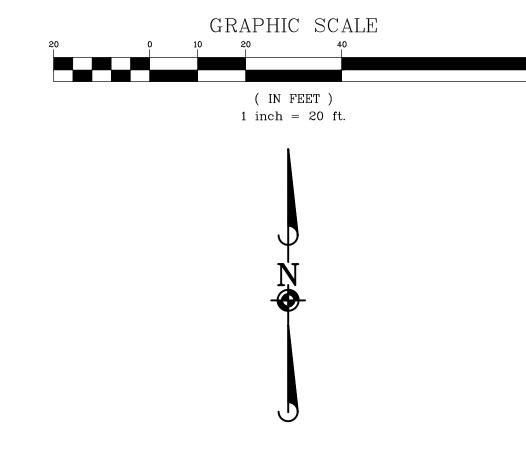
Property Owner Affidavit

Applicant Name: GATENAY (BAPANY, L.C.	
he receipt of this application at the time of submittal does not guarantee the application complies with all	
equirements of the Washoe County Development Code, the Washoe County Master Plan or the pplicable area plan, the applicable regulatory zoning, or that the application is deemed complete and will e processed.	
TATE OF NEVADA)	
COUNTY OF WASHOE)	
GATEWAY COMPANY, L.C.	
(please print name)	
eing duly sworn, depose and say that I am the owner* of the property or properties involved in this pplication as listed below and that the foregoing statements and answers herein contained and the information herewith submitted are in all respects complete, true, and correct to the best of my knowledge and belief. I understand that no assurance or guarantee can be given by members of Planning and Building.	
(A separate Affidavit must be provided by each property owner named in the title report.)	
Assessor Parcel Number(s): 148-130-04	
Printed Name PAUL TANGUAY	
Printed Name	
Signed	
	N
Address 985 Damente Ranch P	Zwy
5te. 210	/
Reno, NV 89521	
Subscribed and sworn to before me this 1514 day of Much , 2022. (Notary Stamp)	
WENDY L. SPARKS Notary Public - State of Nevada Appointment Recorded in Washoe County	
My commission expires: 4/10/2023 No: 15-1271-2 - Expires April 10, 2023	
Owner refers to the following: (Please mark appropriate box.)	
□ Owner -	
☐ Corporate Officer/Partner (Provide copy of record document indicating authority to sign.)	
☐ Power of Attorney (Provide copy of Power of Attorney.)	
 Owner Agent (Provide notarized letter from property owner giving legal authority to agent.) 	
☐ Property Agent (Provide copy of record document indicating authority to sign.)	
□ Letter from Government Agency with Stewardship	

Property Owner Affidavit

Applicant Name:	5 LLC
	_
requirements of the Washoe County Development	tal does not guarantee the application complies with all ent Code, the Washoe County Master Plan or the ing, or that the application is deemed complete and will
STATE OF NEVADA)	
COUNTY OF WASHOE)	
qs	LLC
(please	print name)
being duly sworn, depose and say that I am the application as listed below and that the foregoin information herewith submitted are in all respects of and belief. I understand that no assurance or g Building.	owner* of the property or properties involved in this g statements and answers herein contained and the complete, true, and correct to the best of my knowledge uarantee can be given by members of Planning and
	each property owner named in the title report.)
Assessor Parcel Number(s): 145-130-	-04
	Printed Name PAUL TANGUAY Signed Address 985 Damonte Rand Akwy Ste. 210 Reno, NV. 89521
Subscribed and sworn to before me this	(Notary Stamp)
Notary Public in and for said county and state My commission expires: 4/10/2023	WENDY L. SPARKS Notary Public - State of Nevada Appointment Recorded in Washoe County No: 15-1271-2 - Expires April 10, 2023
*Owner refers to the following: (Please mark appro	opriate box.)
☐ Owner	•
	record document indicating authority to sign.)
☐ Power of Attorney (Provide copy of Power	
	property owner giving legal authority to agent.)
☐ Property Agent (Provide copy of record do	
☐ Letter from Government Agency with Stew	, ,






BASIS OF BEARINGS

PARCEL MAP 3633, FILE NUMBER 2434419, OF THE OFFICIAL RECORDS OF WASHOE COUNTY NEVADA.

BASIS OF ELEVATION

WASHOE COUNTY STATION "CWM216" TAKEN AS ELEVATION OF 5754.97. SAID STATION BEING A CL INTERSECTION STREET MONUMENT LOCATION AT THE INTERSECTION OF BENNINGTON COURT & JOY LAKE ROAD.



DALES LANE LIFT STATION SUP **GRADING PLAN**

DALES LANE SEWER LIFT STATION

SPECIAL USE PERMIT

April 2022



Prepared For:

QS LLC

Prepared By:



241 Ridge Street, Suite 400 Reno, NV 89501

4785 Caughlin Parkway Reno, NV 89519

TABLE OF CONTENTS

Project Location	2
Existing Conditions	
Application Request	7
Project Description & Justification	7
Visual Impacts	<u>c</u>
Access	13
Trip Generation	13
Findings	13
LIST OF FIGURES	
Figure 1: Project Location – Subject Parcel	2
Figure 2: Project Location - Proposed Sewer Lift Station Site	3
Figure 3: Surrounding Property Designations	4
Figure 4: Master Plan Designation	5
Figure 5: Zoning Designation	6
Figure 6: Project Summary	7
Figure 7: Site Plan	ε
Figure 8: Site Photographs	
Figure 9: Example of Similar Use	
-	

APPENDICES

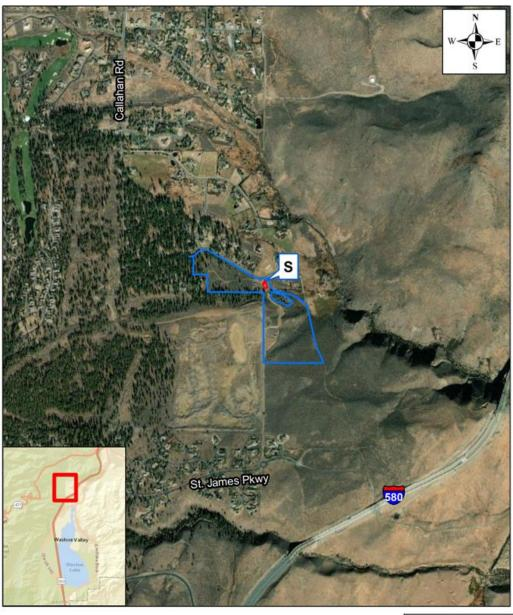
- SUP Application
- Property Owner Affidavits
- Plan Set
- Preliminary Hydrology Report
- Technical Sewer Memo



PROJECT LOCATION

The proposed sewer lift station is located southwest of the intersection of Callahan Road and Dales Lane (5,244 sq. ft. portion of APN 148-130-04). Please note that a separate application will be submitted so that the proposed sewer lift station will be on a separate parcel. The proposed sewer lift station will ultimately be located on one 5,244 sq. ft. parcel.

Figure 1: Project Location





2,000 Feet

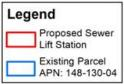






Figure 2: Project Location- Proposed Sewer Lift Station



EXISTING CONDITIONS

The proposed sewer lift station was previously approved and permitted by Washoe County. The project site (portion of existing parcel where the sewer lift station will be located) was previously graded and disturbed in anticipation of this proposed sewer lift station. The existing parcel (surrounding the proposed sewer lift station parcel) is undeveloped and is approved for single family residential development. The parcels surrounding the existing project parcel are developed with single family residential uses or are undeveloped.

The Master Plan designation of the parcel is Suburban Residential (SR) and the zoning designation is Low Density Suburban (LDS).

Figure 3: Surrounding Property Designations

Direction	Master Plan	Zoning	Existing Land Use
North	Suburban Residential	Low Density Suburban	Single Family Lots/
	Rural Residential	Medium Density Rural	Undeveloped
East	Rural Residential	High Density Rural	Single Family Lot/ Undeveloped
South	Open Space	Open Space	Undeveloped
West	Suburban Residential	Low Density Suburban	Undeveloped



Figure 4: Master Plan Designation – Suburban Residential (SR)

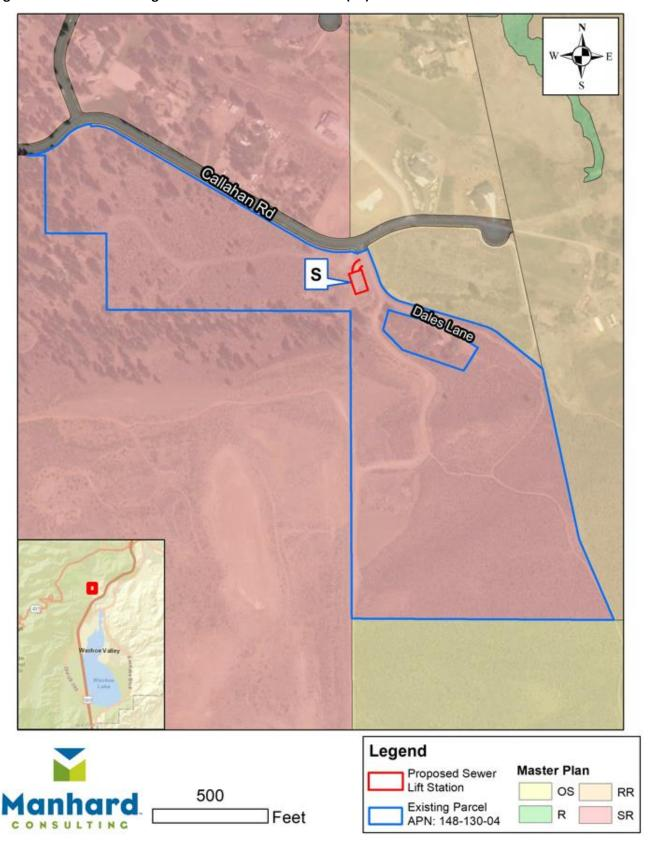
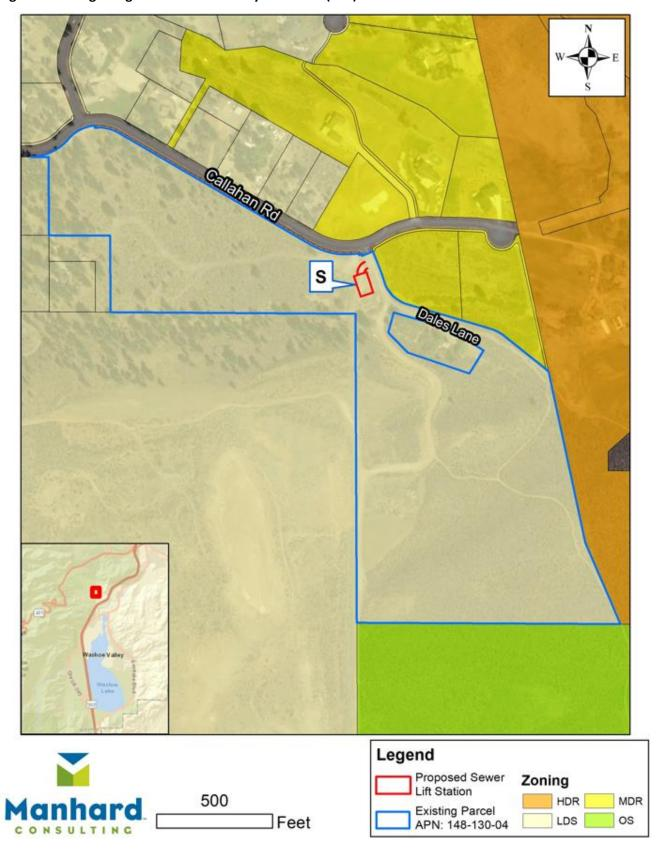


Figure 5: Zoning Designation – Low Density Suburban (LDS)



APPLICATION REQUEST

The enclosed application is a request for:

A Special Use Permit for the installation of a sewer lift station (Utility Services).

PROJECT DESCRIPTION & JUSTIFICATION

The proposed sewer lift station is a critical piece of infrastructure that will assist in providing sewer services to existing and approved residential development (within the Dales Lane Sewer Lift Station Contribution Area, see Sewer Memo). The construction of the sewer lift station is planned to occur with residential development to meet the demand of new lots and demand from existing lots. It is sized for 264 units, with a peak flow of 0.214 MGD The proposed sewer lift station is necessary to provide public sewer service to this area due to topographic constraints and location of existing sewer infrastructure.

A separate application will be submitted so that the proposed sewer lift station will be on a separate parcel and is anticipated to run concurrently with this request. The project area will ultimately be located on one 5,244 sq. ft. parcel (57' x 92').

The sewer lift station parcel will contain all the lift station mechanical components within a secure, fenced area. The majority of the mechanical equipment will be located underground, which is less intrusive visually and reduces the minimal noise emitted from the facility.

Improvements associated with the sewer lift station will include an associated 30 ft. utility access easement for a 20 ft. access drive to connect the sewer lift station facility to Dales Lane. The sewer lift station will be fully fenced for security.

The facility will be owned and maintained by Washoe County.

The sewer lift station was previously approved and permitted by Washoe County (Callamont Associates, LLC, Development Lift Station Study June 14, 2004). The proposed updated design will meet current code standards.

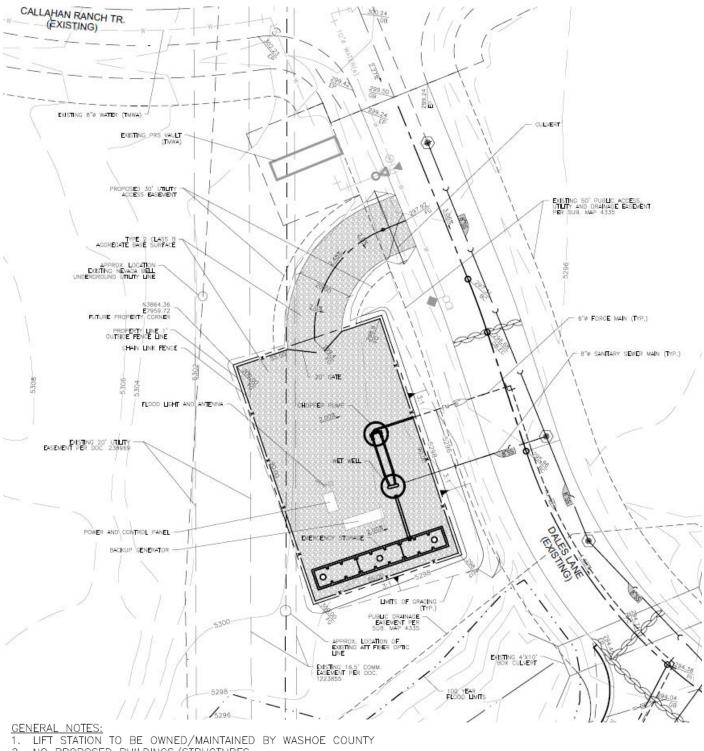
The gravity sewer main into the sewer lift station and the force main out of the sewer lift station will be part of a separate permit. The existing approved plans include that this lift station will receive flows from an 8" sewer main and discharge flows in a 6" force main.

Figure 6: Project Summary

Project Summary		
Existing Parcel	41.94 acres	
Proposed Sewer Lift Station Parcel	.12 acres (5,244 sf)	
Estimated Capacity of Facility	0.214 MGD	
Project Access	From Dales Lane (30 ft. access easement with 20 ft. access drive)	



Figure 7: Site Plan (full size Site Plan submitted with Application)



- 2. NO PROPOSED BUILDINGS/STRUCTURES
 3. FUTURE PARCEL AREA = 5,244 SF (BY SEPARATE ENTITLEMENT)
 4. LIMITS OF GRADING/DISTURBANCE = ±8,000 SF
 5. APPROXIMATE EARTHWORK = ±400 CY



Sewer Lift Station Design

The sewer lift station will be designed in accordance with Washoe County standards.

As included in the attached Sewer Technical Memorandum, the peak daily flow has been used to determine the size of lift station. Lift station wet well sizing takes into consideration the fill time, based on average flow, and the minimum pump cycle time. Sound engineering practice dictates that the minimum wet well volume in gallons be one quarter of the product of the minimum pump cycle time, in minutes, and the total pump capacity, in gallons per minute. The volume of the wet well should provide a retention period not to exceed 30 minutes of average daily design flow. In addition, regional lift stations should be provided with additional wet well capacity for redundancy. When selecting the minimum cycle time, the pump manufacturer's duty cycle recommendations shall be utilized. Starting and stopping more than seven times an hour for any one pump is not recommended.

Emergency operation is provided to protect public health by preventing sewer back-ups and subsequent discharge into streets and other public or private property. The most common emergency would be a power outage. The lift station is equipped with standby generators to provide a backup power supply. Specific wet well sizing and back-up power requirements are based on individual station location, response time, capacities, and severity of impacts from any sanitary sewer overflow.

VISUAL IMPACTS

Because the majority of the mechanical equipment will be located underground, the proposed sewer lift station will have minimal visual impact. As shown on the Site Plan (Figure 6), only the emergency backup generator and electrical panel will be located above-ground, with the mechanical equipment underground. The site will be fully fenced with a chain link fence.

To demonstrate what the site will look like, Figure 8 shows a similar Washoe County sewer lift station located in Spanish Springs.



Figure 7: Site Photographs









Figure 9: Example of a Similar Use Washoe County Sewer Lift Station, cont.



ACCESS

The proposed sewer lift station will be accessed from Dales Lane through a 20 ft. access drive, within a 30 ft. utility access easement, to connect the sewer lift station facility to Dales Lane.

TRIP GENERATION

The trip generation associated with the sewer lift station is only based on general maintenance of the facility. It is estimated that there will be +/- 1 trip per week for maintenance activities. The trip generation for this lift station does not warrant a traffic impact report per the Washoe County trip generation regulations that only require a study for projects generating 80 or more weekday peak hour trips.

FINDINGS

This project has been designed to consider the following:

Special Use Permit Findings (Section 110.810.30)

a) <u>Consistency.</u> The proposed use is consistent with the action programs, policies, standards and maps of the Master Plan and the applicable area plan;

The proposed sewer lift station is anticipated in the Washoe County Master Plan Forest Area Plan (Appendix A Reynen and Bardis Specific Plan). The proposed sewer lift station will serve approved and existing residential lots within the Dales Lane Sewer Lift Station Contribution Area.

(b) <u>Improvements.</u> Adequate utilities, roadway improvements, sanitation, water supply, drainage, and other necessary facilities have been provided, the proposed improvements are properly related to existing and proposed roadways, and an adequate public facilities determination has been made in accordance with Division Seven;

The proposed sewer lift station will assist in the provision of public sewer service for the approved and existing residential lots within the Dales Lane Sewer Lift Station Contribution Area. The site is proposed because of the elevation.

(c) <u>Site Suitability</u>. The site is physically suitable for the type of development and for the intensity of development;

The proposed location is anticipated in the Washoe County Master Plan Forest Area Plan, and is proposed because of the site elevation.

(d) <u>Issuance Not Detrimental.</u> Issuance of the permit will not be significantly detrimental to the public health, safety or welfare; injurious to the property or improvements of adjacent properties; or detrimental to the character of the surrounding area;



The proposed sewer lift station will benefit the approved and existing lots within the Dales Lane Sewer Lift Station Contribution Area by assisting in the provision of public server services. The minimal visual and noise impacts will be further reduced by located the majority of the mechanical equipment underground.

(e) <u>Effect on a Military Installation.</u> Issuance of the permit will not have a detrimental effect on the location, purpose or mission of the military installation.

N/A.



Civil Engineering

Surveying

Water Resources Management

Construction Management

Landscape Architecture

Land Planning

Technical Memorandum

Dales Lane Sewer Lift Station Washoe County, Nevada

To: Tim Simpson, P.E., Washoe County Community Services

Department

From: Ralph Wenziger, P.E.

Date: 11/8/21

Subject: Technical Memorandum – Dales Lane Sewer Lift Station

Manhard Consulting has prepared this Technical Memorandum in support of the Dales Lane Sewer Lift Station, force main, and contributing area. Included with this memorandum is Exhibit 1 showing the proposed contributing area, lift station location, and force main route that will ultimately discharge at the existing Montreux sewer lift station at De Chardin Lane.

The purpose of this Technical Memorandum (TM) is to:

- 1. Verify the contributing area, EDU flow rate, and peaking factor.
- 2. Verify the design peak flow rate.
- 3. Verify the force main diameter.

1. Contributing area, EDU flow rate, and peaking factor

The Dales Lane sewer lift station will have a contributing area to serve approximately 264 units and will incorporate areas surrounding Galena Canyon Trail, Callahan Ranch Road and south of the lift station site. The EDU flow rate used will be 270 gpd/unit with a peaking factor of 3 per Washoe County sewer design standards.

2. Design peak flow rate

The above provided information gives a peak flow rate of:

264 units x 270 gpd/unit x 3 PF = 213,840 gpd

Q_{peak} = **0.214 MGD**

Q_{peak} = 148 gpm

 $Q_{peak} = 0.332 cfs$

3. Force main diameter

The force main will be designed with a minimum cleansing velocity of 2.5 fps and a maximum velocity of 5 fps. Assuming a 4" force main will be utilized for the lift station, the calculations are as follows:

 $Q_{peak} = 0.332 \text{ cfs}$

4" pipe area = 0.0873 sf

Velocity = Q/A = 0.332/0.0873 = 3.8 fps

With the proposed peak flow of 0.214 MGD (0.332 cfs), the 4" force main will be adequate for the proposed contributing area while maintaining flow velocity between the required minimum and maximum velocities. The force main length is approximately 9,500 linear feet and the lift station wet well be sized with a 6-foot diameter barrel which will provide a pump cycle time of approximately 6 minutes.

I hope this memo provides adequate support for Dales Lane sewer lift station contribution area and flows. If there are any questions about the data/assumptions above, please do not hesitate to contact me.

Sincerely,

Ralph R. Wenziger, P.E. rwenziger@manhard.com 775-887-5256





Voten Resquices Management

Water & Wastewater Engineering

mount and we safetures

andrenes Architectus

Land Flannin

November 8, 2021

Washoe County Public Works 1001 E 9th St, Reno, NV 89512

Re: Dales Lane Lift Station SUP Preliminary Drainage Study

To Whom it May Concern,

The proposed sanitary sewer lift station is located within APN 148-130-04 near the intersection of Dales Lane and Callahan Ranch Trail of unincorporated Washoe County. The parent parcel is 41.937 acres but the lift station will ultimately be located on a future 0.120 acre parcel to be dedicated to Washoe County.

The project site is on a previously disturbed area southwest of the intersection of Dales Lane and Callahan Ranch Trail. Access will come from Dales Lane just south of an existing Truckee Meadows Water Authority Pressure Reducing Station Vault. The site currently slopes at approximately 2% to 8% from west to east with existing runoff draining to a roadside drainage ditch along the west side of Dales Lane, which discharges to Browns Creek southeast of the project.

The 20' wide access road and surface of the lift station yard will total to approximately 6,000 square feet (0.138 acres) of compacted Type 2 Class B Aggregate Base. Impervious surface improvements such as the manhole lids, backup generator, and power/control panel are expected to total less than 100 SF (0.002 acres).

Given the above information, the proposed project will have a negligible impact to peak storm water runoff. Erosion control and BMP measures will need installed and a SWPPP will need to be prepared and maintained throughout construction, but no further runoff mitigation is recommended.

If you have any questions or concerns, please contact me, Dan Birchfield, at dbirchfield@manhard.com or (775) 321-6522.

Thank you, MANHARD CONSULTING, LTD.

DANIEL C.
BIRCHFIELD
Exp: 12-31-22
CIVIL
No. 208 44

Daniel C. Birchfield, P.E. Senior Project Manager

11/08/2021

From: Karen E. Downs
To: Bronczyk, Christopher
Subject: Dales Lane Sewer Lift Station
Date: Thursday, April 14, 2022 4:03:29 PM

Attachments: <u>image001.png</u>

[NOTICE: This message originated outside of Washoe County -- DO NOT CLICK on links or open attachments unless you are sure the content is safe.]

Hi Chris,

We would like to request waiving the standards of Washoe County Development Code Article 412, Landscaping, for the proposed utility service (Section 110.412.40, Civic and Commercial Use Types.). There are no proposed buildings or structures, and the majority of the sewer lift station/utility service mechanical components will be located underground, with minimal visual impact. Additionally, there are existing trees and shrubs to the south/southeast of the project to provide additional screening. As shown in the application materials, the proposed fencing is consistent with a similar Washoe County sewer lift station facility.

Thank you, Karen

Karen E. Downs | Senior Planner/Project Manager

241 Ridge Street, Suite 400, Reno, NV, 89501 d: <u>775.321.6538</u> | c: <u>775.313.3360</u> | <u>manhard.com</u>



This email has been scanned for email related threats and delivered safely by Mimecast. For more information please visit http://www.mimecast.com