## Community Services Department Planning and Building ABANDONMENT APPLICATION



Community Services Department Planning and Building 1001 E. Ninth St., Bldg. A Reno, NV 89512-2845

Telephone: 775.328.6100

#### Abandonment

Washoe County Code (WCC) Chapter 110, Article 806, Abandonment, provides for the vacation or abandonment of easements or streets. Applications for the vacation or abandonment of a street or easement owned by the County, or a government patent easement, may be initiated by the Board of County Commissioners, Planning Commission, the Director of Planning and Building or an owner of real property abutting an easement or public street right-of-way. See WCC 110.806, for further information.

#### **Development Application Submittal Requirements**

Applications are accepted on the 8<sup>th</sup> of each month (if the 8<sup>th</sup> is a non-work day, the first working day after the 8<sup>th</sup>)

- 1. Fees: See Master Fee Schedule. Bring payment with your application to Community Services Department (CSD). Make check payable to Washoe County. There may also be a fee due to the Engineering and Capital Projects for Technical Plan Check
- 2. Development Application: A completed Washoe County Development Application form.
- 3. **Owner Affidavit:** The Owner Affidavit must be signed and notarized by all owners of the property subject to the application request.
- 4. **Proof of Property Tax Payment:** The applicant must provide a written statement from the Washoe County Treasurer's Office indicating all property taxes for the current quarter of the fiscal year on the land have been paid.
- 5. Application Materials: The completed Abandonment Application materials.
- 6. **Title Report:** A preliminary title report, with an effective date of no more than one hundred twenty (120) days of the submittal date, by a title company which provides the following information:
  - Name and address of property owners.
  - Legal description of property.
  - Description of all easements and/or deed restrictions.
  - Description of all liens against property.
  - Any covenants, conditions and restrictions (CC&Rs) that apply.

### Submit Title Report with "Original Packet" only. You may be requested to provide additional copies, but do not include Title Report in other copies of the packet.

- 7. Site Plan Specifications:
  - a. Lot size with dimensions drawn using standard engineering scales (e.g. scale 1" = 100', 1" = 200', or 1" = 500') showing all streets and ingress/egress to the property.
  - b. Show the location and configuration of all proposed buildings (with distances from the property lines and from each other), all existing buildings that will remain (with distances from the property lines and from each other), all existing buildings that will be removed, and site improvements on a base map with existing and proposed topography expressed in intervals of no more than five (5) feet.
  - c. Show the location and configuration of wells, septic systems and leach fields, overhead utilities, water and sewer lines, and all easements.
  - d. Show locations of parking, landscaping, signage and lighting.
- 8. Application Map Specifications: Map to be drawn using standard engineering scales (e.g. scale 1" = 100', 1" = 200', or 1" = 500') clearly depicting the area subject to the request, in relationship to the exterior property lines. All dimensions and area values shall be clearly labeled and appropriate symbols and/or line types shall be included in the map legend to depict the map intent.

- 9. Packets: Three (3) packets and a flash drive any digital documents need to have a resolution of of 300 dpi. One (1) packet must be labeled "Original" and contain a signed and notarized Owner Affidavit. Each packet shall include one (1) 8.5" x 11" reduction of any applicable site plan, development plan, and/or application map. These materials must be readable. Labeling on these reproductions should be no smaller than 8 point on the 8½ x 11" display. Large format sheets should be included in a slide pocket(s). Any specialized reports identified above shall be included as attachments or appendices and be annotated as such.
- Notes: (i) Application and map submittals must comply with all specific criteria as established in the Washoe County Development Code and/or the Nevada Revised Statutes.
  - (ii) Appropriate map engineering and building architectural scales are subject to the approval of the Planning and Building and/or Engineering and Capital Projects.
  - (iii) All oversized maps and plans must be folded to a 9" x 12" size.
  - (iv) Based on the specific nature of the development request, Washoe County reserves the right to specify additional submittal packets, additional information and/or specialized studies to clarify the potential impacts and potential conditions of development to minimize or mitigate impacts resulting from the project. No application shall be processed until the information necessary to review and evaluate the proposed project is deemed complete by the Director of Planning and Building.
  - (v) **Labels:** If the assigned planner determines the abandonment will affect the access to a mobile home park, the applicant will be required to submit three (3) sets of mailing labels for every tenant residing in the mobile home park.

## APPLICATION

#### Washoe County Development Application

Your entire application is a public record. If you have a concern about releasing personal information, please contact Planning and Building staff at 775.328.6100.

Project Information	S	Staff Assigned Case No.:					
Project Name: Ormsby	Lane part	ial abandonmen	t				
Project		rtion of Ormsby Lane at it's					
Project Address: Intersection of	Churchill Drive and O	rmsby Lane Washoe County Neva	da.				
Project Area (acres or square fe	et): 12,937 Square Fe	ət.					
Project Location (with point of re	eference to major cross	streets AND area locator):					
Intersection of Ormsby Lane a	nd Churchill Drive W	ashoe County, Nevada. Ref. V	icinity map attached.				
Assessor's Parcel No.(s):	Parcel Acreage:	Assessor's Parcel No.(s):	Parcel Acreage:				
N/A	N/A						
Indicate any previous Wash Case No.(s). None	oe County approval	s associated with this applica	tion:				
Applicant Inf	ormation (attach	additional sheets if neces	sary)				
Property Owner:		Professional Consultant:					
Name: Washoe County		Name: Summit Engineering Co	rporatiom				
Address: 1001 East 9th Street		Address: 5405 Mae Anne Aven	ue				
Reno, Nevada	Zip: 89512	Reno, Nevada	Zip: 89523				
Phone: 775-328-2003	Fax:	Phone: (775) 747-8550	Fax: 747-8559				
Email:		Email: tom@summitnv.com					
Cell:	Other:	Cell: 775-750-8803	Other:				
Contact Person: Planning Depa	artment	Contact Person: Thomas H. Ga	allagher, P.E., P.L.S.				
Applicant/Developer:		Other Persons to be Contac	ted:				
Name: Robert and Debra Patter	son	Name: Christopher Pingree					
Address: 3990 Churchill Drive		Address: 3925 Doc Olena Court					
Washoe County Nevada	Zip: 89704	Washoe Valley, NV	Zip: 89704				
Phone: (775) 849-2837	Fax:	Phone: Fax:					
Email:robertwp@charter.net		Email:					
Cell:	Other:	Cell: 775-870-6195	Other:				
Contact Person: Robert Patters	on	Contact Person: Christopher P	ingree				
	For Office	Use Only					
Date Received:	Initial:	Planning Area:					
County Commission District:		Master Plan Designation(s):					
CAB(s):		Regulatory Zoning(s):					

#### Abandonment Application Supplemental Information

(All required information may be separately attached)

#### 1. What and where is the abandonment that is being requested?

Eastern terminus of Ormsby Lane (dead end) beyond it's intersection with Churchill Drive (ref. vicinity map) attached.

2. On which map or document (please include with application) is the easement or right-of-way first referenced?

Washoe Valley Farms Subdivision as recorded in the office of the Washoe County Recorder as document number 282770 Tract Map 572 recorded January 8, 1958.

3. What is the proposed use for the vacated area?

To eliminate unnecessary public access for dumping and rear and side yard access to parcels 050-351-14 and 050-304-03.

4. What replacement easements are proposed for any to be abandoned?

Easements and access for any public utilities will be reserved as requested by Washoe County.

5. What factors exist or will be employed to prevent the proposed abandonment from resulting in significant damage or discrimination to other property in the vicinity?

No damages will occur to adjacent properties. The State of Nevada has approximately 3,670 feet of frontage on Ormsby Lane terminating at the western end of the requested abandonment.

6. Are there any restrictive covenants, recorded conditions, or deed restrictions (CC&Rs) that apply to the area subject to the abandonment request? (If so, please attach a copy.)

*	Yes	*	NoX

#### **IMPORTANT**

#### **NOTICE REGARDING ABANDONMENTS:**

To the extent that Washoe County does not own the easements in question, it cannot abandon them. Therefore, an abandonment request is in effect a "quitclaim" by the County of whatever interest it might have in the easements in favor of the owners who applied for the abandonment. For example, if the abandonment is approved by Washoe County and recorded, it will likely affect the allowable building envelope on the property, to the benefit of the applicant. However, even if the abandonment is approved, it should not be construed as an assertion by the County of ownership over the easements in question. To the extent other property owners nearby or other entities might have any ownership interests in these easements, an approved abandonment by the County does not affect those interests and the property owners associated with this abandonment are responsible for utilizing whatever legal mechanisms are necessary to address those interests on their own.

## **OWNER AFFIDAVIT**

#### Property Owner Affidavit

Applicant Name: evsor

The receipt of this application at the time of submittel does not guarantee the application complies with all requirements of the Washoe County Development Code, the Washoe County Master Plan or the applicable area plan, the applicable regulatory zoning, or that the application is deemed complete and will be processed.

STATE OF NEVADA )			4 12)
COUNTY OF WASHOE		-	<i>·</i> .
Debra	L.	Patter	nson

#### (please print name)

being duly sworn, depose and say that I am the owner' of the property or properties involved in this application as lated below and that the foregoing statements and answers herein contained and the information herewilk submitted are in all respects complete, true, and correct to the best of my knowledge and belief. I understand that no assurance or guarantee can be given by members of Planning and

(A separate Affidavit must be provided by each property owner named in the title report.)


Printed No.

Assessor Parcel Number(s):\_\_\_\_\_

(	al d	1	110.	,		
R	State	4 A	Neve	rc/a 3ho	0	
	Bubscribe	and	Swoth	10	belore	me thi
-	10	ANT	The	a.	$\neq$	, NH
N	lotary Put	M/U.		<u>I</u>	Miller and	el estata
					multy said	G MARG

My commission expires: 20/16/

(Notary Stamp) ANTIAL TION SAMACLES INTO A COMPANY AND



\*Owner refers to the following: (Please mark appropriate box.)

Owner

Corporate Officer/Partner (Provide copy of record document indicating authority to sign.)

Power of Atlamey (Provide copy of Power of Atlamey.)

II Owner Agent (Provide notarized latter from property owner giving legal authority to agent.)

£

II Property Agent (Provide copy of record document indicating authority to sign.)

Later from Government Agency with Stewardship

#### Applicant Name: Name

The receipt of this application at the time of submittel does not guarantee the application complies with all requirements of the Washoe County Development Code, the Washoe County Master Plan or the applicable area plan, the applicable regulatory zoning, or that the application is desmed complete and will be processed.

STATE OF NEVADA COUNTY OF WASHOE

(please print name)

being duly sworn, depose and say that I am the owner' of the property or properties involved in this application as listed below and that the foregoing stalaments and answers herein contained and the information herewith submitted are in all respects complete, true, and correct to the best of my knowledge and belief. I understand that no assurance or guarantee can be given by members of Planning and

(A separate Affigurit must be provided by each property owner named in the title report.)

**Printed Nam** 

Assessor Parcel Number(s):\_\_\_\_\_\_


Aririmes State of iverada County of Washac Subscribed and swom to belote me toth day of

Notary Public in and for said county and state

My commission expires:

\*Owner refers to the following: (Please mark appropriate box.)

89704



APPT. NO. 19-5486-02 My App. Expires Oct. 16, 2023

Owner 

Corporate Officer/Partner (Provide copy of record document indicating authority to sign.)

D Power of Attorney (Provide copy of Power of Attorney.)

Ci Owner Agent (Provide notarized letter from property owner giving legal authority to agent.)

Property Agent (Provide copy of record document indicating authority to sign.)

Latter from Government Agency with Stewardship

## TAX LETTER

Washoe County Treasurer Tammi Davis Witches County Tradaute P.O. Box 30035 Rend. NY 185525-3034 (h): (775) 526-2516 Jac. (775) 525-2800 English, taxing adapting incompany as

Assessment Information

	Back to Accour	t Detail Cl	nange of Address	Print th	is Page	Disclaimer
Collection				Triffe en	ins ruge	<ul> <li><u>ALERTS</u>: If your real property taxes are</li> </ul>
Collection	Collection	Tems	Total Che	ockout View		delinquent, the search results displayed may not reflect the correct amount owing. Please contact our office
Pay Online	D					for the current amount
		the oldest charg	e first.			due.
Select a pa Total Du Oldest D OPartial		ADI	D TO CART			<ul> <li>For your convenience, online payment is available on this site.</li> <li>E-check payments are accepted without a fee However, a service fee does apply for online credit card</li> </ul>
Washoe C	ounty Parcel In	formation				payments. See Payment
Ρ	arcel ID		Status		Last Update	Information for details
0!	5048601		Active	7/8/	2021 1:40:48 AM	
3990 CHUR	I, RÖBERT W & D CHILL DR ALLEY, NV 89704		WC	O CHURCHILL TY NV	DR	Please make checks payable to: WASHOE COUNTY TREASURER Mailing Address: P.O. Box 30039 Reno, NV 89520-3039
	lick on desired	tax year for du	e dates and fur	ther details)		Overnight Address: 1001 E. Ninth St., Ste D140 Reno, NV 89512-2845
Tax Year	Net Tax	Total Paid	Penalty/Fees	Interest	Balance Due	
2021	\$2,011.36	\$0.00	\$0.00	\$0.00	\$2,011.36	
2020	\$1,952.78	\$1,952.78	\$0.00	\$0.00	\$0.00	Payment Information
2019	\$1,895.90	\$1,895.90	\$0.00	\$0.00	\$0.00	A AMERIC INFORMATION
2018	\$1,840.68	\$1,840.68	\$0.00	\$0.00	\$0.00	Special Assessment
2017	\$1,787.07	\$1,787.07	\$0.00	\$0.00	\$0.00	District

# TITLE REPORT

#### FIRST CENTENNIAL TITLE COMPANY OF NEVADA

1450 RIDGEVIEW DR., SUITE 100 \* RENO, NV 89519 (775) 689-8510

- 800 SOUTHWOOD BLVD., SUITE 107 \* INCLINE VILLAGE, NV 89451 (775) 831-8200
- 3700 LAKESIDE DR., SUITE 110 \* RENO, NV 89509 (775) 689-8235
- 4870 VISTA BLVD., SUITE 110, SPARKS, NV 89436 (775) 689-8551
- 896 WEST NYE LANE, SUITE 104 \* CARSON CITY, NV 89703 (775) 841-6580
- □ 3255 SOUTH VIRGINIA STREET SUITE B \* RENO, NV 89502 (775) 800-1981
- 3748 LAKESIDE DRIVE, SUITE 100, RENO NV 89509 (775) 689-1810

#### Issuing Policies Of First American Title Insurance Company

Today's Date: April 23, 2021

#### PRELIMINARY REPORT

Owner:

**To Be Determined** 

Property Address:

3990 Churchill Drive Washoe Valley, NV 89704

**Debra Patterson** 

Escrow Officer: Reno Title Orders

Our No.: 223714-RT

### The information contained in this report is through the date of April 2, 2021 at 7:30 A.M.

In response to the above referenced application for a policy of title insurance, First Centennial Title Company of Nevada, Inc. hereby reports that it is prepared to issue, or cause to be issued, as of the date hereof, an American Land Title Association Standard Coverage Policy of Title Insurance describing the land and the estate or interest therein set forth, insuring against loss which may be sustained by reason of any defect, lien or encumbrance not shown or referred to as an Exception below or not excluded from coverage pursuant to the printed Schedules, Conditions and Stipulations of said Policy form.

This report (and any supplements or amendments thereof) is issued solely for the purpose of facilitating the issuance of a policy of title insurance and no liability is assumed hereby.

Alsa Quesci

by:\_\_\_

Lisa Quilici, Title Officer

#### SCHEDULE A

The estate or interest in the land hereinafter described or referred to covered by this report is:

#### FEE SIMPLE

Title to said estate or interest at the date hereof is vested in:

### ROBERT W. PATTERSON and DEBRA L. PATTERSON, husband and wife, as Joint Tenants

The land referred to in this Report is situate in the State of NEVADA, County of Washoe.

#### SEE EXHIBIT "A" ATTACHED HERETO AND MADE A PART HEREOF

#### SCHEDULE B

At the date hereof Exceptions to coverage in addition to the printed exceptions and exclusions in said policy form would be as follows:

1.	General and Special Taxes for the fiscal year 2020-202	1, including any secured personal
	property taxes and any district assessments, PAID IN H	ULL.
	Total Tax Amount for this fiscal year:	\$2,071.47
	Tax-Cap Abatement Credit:	\$(118.69)
	Total Tax Amount Due for this fiscal year:	\$1,952.78

- 2. Except all water, claims or rights to water, in or under said land.
- 3. Any additional tax that may be levied against said land due to the supplemental tax roll, by reason of a change in ownership or completion of new construction thereon.
- 4. Any liens that may be created for Delinquent Sewer Charges by reason of said premises lying within the City of Reno/Sparks, the County of Washoe (Sewer). Contact the following for Sewer/Water, and/or Tax Assessment information: City of Reno Sewer at (775) 334-2095; City of Sparks Sewer at (775) 353-2360; County of Washoe Sewer at (775) 954-4601; Washoe County Treasurer at (775) 328-2510. Delinquent amounts may be added to and collected through the secured real property tax roll of the Washoe County Assessor's Office and included in the tax installments referenced above.

Any liens as created by the Central Truckee Meadows Remediation District, the Golden Valley Aquifer Recharge Program, or the North Spanish Springs Floodplain Detention Facility. Please fax demands to Washoe County Utilities at (775) 328-3699.

- 5. Liens for delinquent garbage fees, if it be determined that the same has attached to said premises, pursuant to Nevada Revised Statutes Section 444.520.
- 6. Covenants, conditions and restrictions, as contained in a Deed recorded January 16, 1958, in Book 7, Page 413, as Document No. 382128, of Liens and Miscellaneous Records, Washoe County, Nevada; but omitting any covenants or restrictions, if any, but not limited to those based on race, color, religion, sex, sexual orientation, familial status, marital status, disability handicap, national origin, ancestry, or source of income as set forth in applicable state or federal laws, except to the extent that said covenant or restriction is permitted by applicable law.
- 7. Easements, dedications, reservations, provisions, relinquishments, recitals, building set back lines, certificates, and any other matters as provided for or delineated on the Subdivision Tract Map No. 572 referenced in the legal description contained herein.

Reference is hereby made to said Plat for particulars. If one is not included herewith, one will be furnished upon request.

#### SCHEDULE B (Continued)

**NOTE:** This is preparatory to the issuance of an ALTA Extended 2006 Policy of Title Insurance. We have no knowledge of any fact which would preclude the issuance of said ALTA POLICY with Endorsements 9.10.06 and 116 attached.

There is located on said land a Single Family Residence designated as 3990 Churchill Drive, Washoe Valley, NEVADA.

#### EXHIBIT "A" Legal Description

All that certain real property situate in the City of **Reno**, County of **Washoe**, State of **NEVADA**, described as follows:

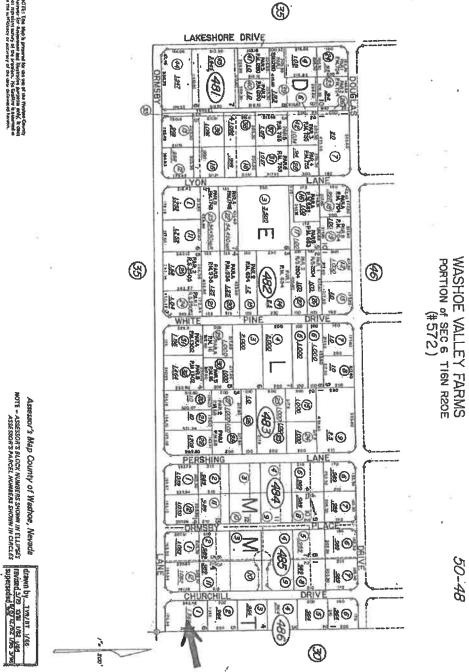
Lot 6 in Block T, of WASHOE VALLEY FARMS, WASHOE COUNTY, NEVADA, according to the map thereof, filed in the office of the County Recorder of Washoe County, State of Nevada, on January 9, 1958, File No. 282770, Tract Map No. 572.

APN: 050-486-01

**End of Report** 



NOTE - ASSESSOR'S BLOCK NUMBERS SHOWN IN ELLIPSES ASSESSOR'S PARCEL NUMBERS SHOWN IN CIRCLES



A.P. NO. 050-486-01 Escrow No. 2001-54613-CAC R.P.T.T. \$ -0-

WHEN RECORDED MAIL TO: Robert W. Patterson 3990 Churchill Drive Carson City, Nev. 89704

MAIL TAX STATEMENT TO: Same as above

#### **GRANT, BARGAIN and SALE DEED**

FOR A VALUABLE CONSIDERATION, receipt of which is hereby acknowledged,

Robert W. Patterson, a married man

do(es) hereby GRANT, BARGAIN and SELL to

Robert W. Patterson and Debra L. Patterson, husband and wife, as Joint Tenants

the real property situate in the County of Washoe, State of Nevada, described as follows:

Lot 6 in Block T of WASHOE VALLEY FARMS, WASHOE COUNTY, NEVADA, according to the map thereof, filed in the office of the County Recorder of Washoe County, State of Nevada, on January 9, 1958, File No. 282770, Tract Map No. 572.

TOGETHER with all tenements, hereditaments and appurtenances, including easements and water rights, if any, thereto belonging or appertaining, and any reversions, remainders, rents, issues or profits thereof.

2001 Dated:

01 1H

Robert W. Patterson

STATE OF NEVADA COUNTY OF Carson

This instrument was acknowledged before me on . Robert W. Patterson.

12/3/2001. by.

au Notary Public

CAROL CODY NOTARY PUBLIC - NEVAD at Recorded in Carson C IN CT My Appl. Exp. Oct. 29, 2004



Diere Barnel Burt Kicmer 00 282770 XX De Le. Ashey Provent and the complex besters, shirt of Honeite. As commission aspères - 7. ed. 10 6.0 Preverse Communication and Maria and Maria Control at the Rossing of Preverse and Maria an Approved and accorded this to be all government times by the transfer HE Ke Manuel Removed Edward S. Pratine more have hereinto set h - White and ALL MAY 282770 32.00 25 . - Gargaline ないないない Attach: : 1 The Utility Bunimetric have been apponent by the Same Acie Panerca. and the Unit Schoolson Co. of hereda. lehn E. Cunan 248.0. April 1/ 1/ 1/ 1/ 1/ Basis of Beerlings words U.S.C. & B.J. Lat - Burk Carris 34 I.P. Cr Chines Subscribed and smarth Minty Poster State of Abrands S.E. \* ţ.

1

e i

ļ

	99 8 7/8/7	CE2965 - W. SO.ELSO.W Last ABELING T	
4	and and and and and a series	and and and an and and and and and	
			1-12
	ANT ANT ANT ANT	A Company of the second s	トービートレンティー
			3
	Live and a second	to a first the second s	2
1	ar I a a a		1 ANDO
1	ANN B WIN WIN CONTRACTOR	A A A A A A A A A A A A A A A A A A A	205
		2 2 2 2 2 2 2 2 2 2 2 2 2 2 2 2 2 2 2	シリンドンビン
1	W Y Cam an I am Y C ass JARO AM AN AN C ASSA		コレーン
1			
	8 4 × 18	A R R R R R R R R R R R R R R R R R R R	
1	Real Case		
1	and share of the state		
)C	ROOM H H H H H H		
3	1011		
5-34 #	A Stand and and Stand	107310 of the state of the stat	
100	NO S C NUM NIN	and a with a with a set with a set of the se	
8.7 BU	the second secon		
	Roff was and the same		
		1 10 10 10 10 10 10 10 10 10 10 10 10 10	
	and the second of the second s		
	101 1 1 1 1 1 1 1 0 0 1		
	1 4 8 1 1 1 1 1 1 1 1 1 1 1 1 1 1 1 1 1		
		S	
	Mind Stan And And Stan	HALESON CONTRACTOR AND CONTRACTOR OF CONTRAC	<b>L</b> 湖
		The second	1494
	1 × 2 × 1 × 333		888
	2 2 2 0 2 0 2 1 2 1 2 1 2 1 2 1 2 1 2 1		in h
	A Cast of Cast of the Barrows		1 20
	0		53
	and the second s		
	9 WIN, WIN, WIN, 9		
,a		אחפרוב 357. שהנכנאהם עמי	
1073 1973 5 1973 55 1973 55 1973	16 Call and an St. and	24/00 UNIC - W. C. D. A. W. 17/	
ud '		an an ann an an Anna Anna Anna Anna Ann	
	-		

î

.

### DECLARATION

And the state of the second state

413-65

THIS DECLARATION OF RESTRICTIONS made this 14th day January, 1958, by WASHOE VALLEY FARMS, WASHOE COUNTY NEVADA, a partnership consisting of MAXWELL J. FENMORE and CARL N. HICKS hereinafter sometimes referred to as "Declarant",

A . . . . .

1. 2. 8.

#### WIINBSSETH

WHEREAS, the said Declarants are the owners of all of the lots or parcels of real property situate in the County of Washoe, State of Nevada, described as: . . . .

All that real property embraced within the exterior boundaries of WASHOE VALLEY FARMS, WASHOE COUNTY NEVADA according to the official plat thereof filed in the office of the County Recorder of Washoe County, Nevada, on January 9, 1958, under file number 282770.

and

WHEREAS, Declarants are about to sell all or a portion of the said lots and desire to subject all of the said lots to the respective conditions, restrictions and covenants hereinafter set forth for the benefit or each and every lot hereinafter described, and for the benefit of the present and subsequent owners of each of said lots.

NOW, THEREFORE, said Declarants hereby declare that each and every lot above described shall be conveyed subject to the conditions, restrictions, and covenants hereinafter set forth, to-wit:

#### ARTICLE

#### ENERAL PURPOSE OF RESTRICTIONS

The real property affected hereby is subjected to the conditions, restrictions and charges herein contained to provide an orderly, pleasant settlement, community or neighborhood of persons and to provide a good type of quality of improvements on said property which is to be used for agricultural and residential purposes only and for the preservation of value and for the benefit of each and every part of said property.

ARTICLE II.

1. None of said parcels shall be used except for agricultural or residential purposes and only such dwellings shall be exected and maintained upon any such parcels as conformed to the minimum requirements for health and safety as provided by any county ordinances adopted by Washoe, County relating thereto now or hereafter related thereto.

Beach and the second

2. No offensive activities shall be carried on on said property, nor shall anything be done thereon which shall be or with become a nuisance or annoyance to the neighborhood. Statistics,

3. Farm livestock and poultry of all kinds except goats and swine may be raised, bred or kept on any parcels within ' said subdivision. 

#### ARTICLE III. LOCATIONS OF BUILDINGS .

in in

 $\mathcal{T}_{i}$ 

. 1. No building structures shall be located on any parcel or tract of the subdivision within TNENTY (20) FEET of any front or side street line nor nearer than FIVE (5) FEET to any - arer't adjoining side site line.

· Str. .... 2. All easements shall be kept free and clear of obstructions and adjoining parcel owners shall not obstruct any such easement for any purpose whatsoever.

ARTICLE IV.

.

#### DECLARATION OF COVENANTS

1. All of the covenants and restrictions set forth in this Declaration of Restrictions are imposed upon said property to the extent herein contained for the direct benefit thereof as a part of the general plan of development and improvement thereof hereby adopted by Declarants. Said covenants and restrictions shall run with the land and shall be binding upon Declarants and upon all persons claiming under Declarants or under their successors and assigns for a period of twenty-five (25) years from the data these covenants.are recorded, after which time said covenants shall be automatically extended for successive periods of five (5) years unless an instrument signed by a majority of the then owners of . the lots has been recorded, agreeing to change said covenants in whole or in part; provided, however, that these covenants may be amended, modified, abrogated or rescinded by recordation in the office of the County Recorder of Washoe County, Nevada, of a Supplemental Declaration of Restrictions duly executed and acknow-ledged by the owners of not less than seventy-five (75) percent of the above described lots.

Mar in 195 2. This Declaration of Restrictions shall be binding upon . and inure to the benefit of the Declarants, their successors and the state of the s assigns.

- 18 18 m ARTICLE IV.

#### VIOLATION AND ENFORCEMENT

The conditions, restrictions or covenants, herein contained 1. shall bind and inure to the benefit of and be enforceable by Declarants, or their successors or assigns, but also for the owner. or owners of any of said lots, to institute and prosecute any proceeding at law or in equity against Declarants or any person, ~2-

 $S_{2,2,2}$ 

firm, or corporation violating or threatening to violaterany of a the covenants, conditions or restrictions herein contained, and such action may be maintained for the purpose of preventing their violation or to recover damages for a violation, or for both of such purposes. The failure of Declarants or their successors or assigns, or of any owner of any of said lots, to enforce any of the conditions, restrictions, and covenants herein contained shall in no way or event be deemed a waiver of the right to enforce. such conditions, restrictions or covenants thereof. Nothing herein contained shall be construed as preventing the application of any remedies given by law against a nuisance, public or private, or the otherwise, but the remedies herein contained shall be in addition to any other remedies given by law. 

2. If any article, paragraph, subdivision of paragraph sentence, clause or phrase contained in this Declaration of Restrictions shall be held to be invalid by any Court for any reason, the invalidation thereof shall in nowise affect the validity of any other portion of this Declaration of Restrictions, it being the intent of Declarants that the whole of said Declaration, of Restrictions, with the exception of such invalidated portion or . portions, shall remain in full force and effect.

IN WITNESS WHEREOF, the said Declarants have hereun their hands the day and year first above written.

STATE OF NEVADA

COUNTY OF WASHOE

On this 16th day of January, 1958, before me, the undersi aned a Notary Public, in and for the aforesaid County and State, personally appeared CARL N. HICKS, and MAXWELL J. FENMORE, known to me to be the partners in the partnership known as WASHOE VALLEY FARMS, WASHOE COUNTY NEVADA, and who duly acknowledged to me that they executed the foregoing Declaration of Restrictions freely and voluntarily and for the uses and purposes therein mentioned. ÷.

IN WITNESS WHEREOF, I have hereunto set my hand and affixed my official seal the day and year in this certificate first Above written. 16.

> /s/ George Lodse • • •

.\*

: (SEAL)

12.24

/s/ Carl N. Hicks

/s/ Maxwell J. Tenmore Maxwell J. Fenmore

Carl N. Hicks

Notary Public in and for the County of Washoe, State of Nevada My commission expires 7/14/70; DOCUMENT NO. 283128 Filed for record at the request of MEVADA TITLE GUARANTY C AN 16 1958 at 10 Minutes past 3 o'clock P.M. DOCUMENT NO. 283128 ·.... Recorded in Book 7. of LIENS AND MISCELLANFOUS Page 413., Records of Washoe County, Nevada. Delle B. Boyd, County Recorder Feet \$4.35 -3- By /B/ M. Z. MoLeod De 114

Burg Tank But Kenie Filsk for used wege lagued of former NY 16 for Journay 9-1958 at 6 min gear 18 Beland at 12:12 Records of weather County Mars 282779 אינגיגיציר געובע איין געובעיין געוניין A second state of a start of farmer 1. and second start and start and second start and seco 13 of Machine, Sinte of Normali Among a letter and a first souther was approved by the floodent Decise of theme, there is the south county on the 200 all and a Decise and the south of the sou TT RET by the board of texa Marsall De Timmer Edward Swomen wars have hereunts set why part of the second Appropried and according this to day of San - thys and 282.770 32m2 30 75 . the stand of the s Carl Hick State of Angele La and they are Attast: 1 the Athlike Comparise to the series operated by the starts leaved as the file operation of the series of the serie Downy: survey and strated and the first first first first and the second strategy and the second strategy of the second strategy and the second strategy and stra John E. Cunan Batri of Benning word in U.S.C. & B.S. Lot a Black Carners 35 LP. Sharibed and Denn le for HALLY PURK Meth of Merida S.S. Atter Atter a . ţ,

ì

-----

ł

1

Yo' a	3 MY7	5 6 <b></b>	C T 0.000	14	ster t.		w.	1	
-	1 1 1 1 1 1 1 1 1 1 1 1 1 1 1 1 1 1 1	22000	N.		A4 6	1			5,20
242 2		100	31	8	29989		1		ی میل جنر ایر کم انداک این کا تک نار
	6 2 1 0 2		07329	]	7		7	and a second	λ.
-or-	1 1	2	f"	4	* .	20	2.4		577
1 1 1	1 1 2		or the	,09507	0				126V 2 226N 2
ANN , MER	202 B			an a	1 5		7	1	0
1.0			10 g	e p	9 PP	No.		6 3	1
w ) ("ww	THEN, NOW	3 6 am	N. 0. 35 .59 #	51	doneer			1312 - 23	s be let
1 1.6 1	100315		preserved	a 16	a) 1, u	NE II	7	2	
No X 10	10 10 10 10 10 10 10 10 10 10 10 10 10 1		Spill	A 100	**	- 12 M	- (		
2+01	4		28.75	2 27517	a DI 8	NA IN			l'atume le se l Arandes mobe
2.01	Name o :			2010		3	200		See l'aiten Tor Aban
1 1 1 1 1 1 1 1 1 1 1 1 1 1 1 1 1 1 1	810 2 1 6	1	0.	24	1			N 34	Matter:
		14 12	No.		90		1 9	10	Armalan enrent
La Straw	AFUT 187.551		- 1000	J L	AN 395	][			The sea
R R	100100 10000	18	in the second	A STAT	10	- Ale	6		y Econo
-717 - 10 - 11 - 11 - 11 - 11 - 11 - 11	1 × 6	8	1000		g		Record Records	10.5	15 UHING 5 2'-10'
	* U *	19710	1975179	1	а   ю   1		NF 12		Indicates Indicates
2101	Jam 0 F		14 6	a a	in P		-	1 23	
100	1 2 JAN		0	- A	b		184	·	
a J and		PERSON	2011	e	1.1	121	348 242	···· ··· ··· ··· ··· ··· ··· ··· ··· ·	3
	-		1 .		No. o	10		R is is	
and Care	ALA ATA		*. N 25 . CP 34	A C WW	,8750 ,8750				and a state
10 1 1 1 1 1 1 1 1 1 1 1 1 1 1 1 1 1 1	1 ALL		18 H C	. * *	AL S	an ini	· ·	41	5
,#1# ,#1	W20 Orstr	9		19385	2755				
2	6 28 CI 8	F	× °		× .	84 81		, and []]	- ti 10.56 h.
0	* 0 N 10 *	- 1 - 1	0 1	13	1.00500	-	and the second	A	55555 g
	ALM		r ( v		1 2	8	· · · · ·	·	-
	0 111 0	4 1	0	9 N -	North State	- AN	357		
and any	A.S. A.S.	, let.	_ 1	H. SZ. 87168 W	Sugar and	3/1/2 10	MI Chant	17/18/2538	
					60				

ì

### FIRST CENTENNIAL TITLE COMPANY OF NEVADA

- 1450 RIDGEVIEW DR., SUITE 100 \* RENO, NV 89519 (775) 689-8510
- 800 SOUTHWOOD BLVD., SUITE 107 \* INCLINE VILLAGE, NV 89451 (775) 831-8200
- 3700 LAKESIDE DR., SUITE 110 \* RENO, NV 89509 (775) 689-8235
- 4870 VISTA BLVD., SUITE 110, SPARKS, NV 89436 (775) 689-8551
- 896 WEST NYE LANE, SUITE 104 \* CARSON CITY, NV 89703 (775) 841-6580
- 3255 SOUTH VIRGINIA STREET SUITE B \* RENO, NV 89502 (775) 800-1981
- 3748 LAKESIDE DRIVE, SUITE 100, RENO NV 89509 (775) 689-1810

#### Issuing Policies Of First American Title Insurance Company

#### Today's Date: April 23, 2021

#### PRELIMINARY REPORT

Owner:

**To Be Determined** 

Property Address:

3990 Churchill Drive Washoe Valley, NV 89704

**Debra Patterson** 

Escrow Officer: Reno Title Orders

Our No.: 223714-RT

### The information contained in this report is through the date of April 2, 2021 at 7:30 A.M.

In response to the above referenced application for a policy of title insurance, First Centennial Title Company of Nevada, Inc. hereby reports that it is prepared to issue, or cause to be issued, as of the date hereof, an American Land Title Association Standard Coverage Policy of Title Insurance describing the land and the estate or interest therein set forth, insuring against loss which may be sustained by reason of any defect, lien or encumbrance not shown or referred to as an Exception below or not excluded from coverage pursuant to the printed Schedules, Conditions and Stipulations of said Policy form.

This report (and any supplements or amendments thereof) is issued solely for the purpose of facilitating the issuance of a policy of title insurance and no liability is assumed hereby.

Alia Quesci

by:

Lisa Quilici, Title Officer

#### SCHEDULE A

The estate or interest in the land hereinafter described or referred to covered by this report is:

#### FEE SIMPLE

Title to said estate or interest at the date hereof is vested in:

## ROBERT W. PATTERSON and DEBRA L. PATTERSON, husband and wife, as Joint Tenants

The land referred to in this Report is situate in the State of NEVADA, County of Washoe.

#### SEE EXHIBIT "A" ATTACHED HERETO AND MADE A PART HEREOF

#### SCHEDULE B

At the date hereof Exceptions to coverage in addition to the printed exceptions and exclusions in said policy form would be as follows:

1.	General and Special Taxes for the fiscal year 2020-202	1, including any secured personal
	property taxes and any district assessments, PAID IN F	TULL.
	Total Tax Amount for this fiscal year:	\$2,071.47
	Tax-Cap Abatement Credit:	\$(118.69)
	Total Tax Amount Due for this fiscal year:	\$1,952.78

- 2. Except all water, claims or rights to water, in or under said land.
- 3. Any additional tax that may be levied against said land due to the supplemental tax roll, by reason of a change in ownership or completion of new construction thereon.
- 4. Any liens that may be created for Delinquent Sewer Charges by reason of said premises lying within the City of Reno/Sparks, the County of Washoe (Sewer). Contact the following for Sewer/Water, and/or Tax Assessment information: City of Reno Sewer at (775) 334-2095; City of Sparks Sewer at (775) 353-2360; County of Washoe Sewer at (775) 954-4601; Washoe County Treasurer at (775) 328-2510. Delinquent amounts may be added to and collected through the secured real property tax roll of the Washoe County Assessor's Office and included in the tax installments referenced above.

Any liens as created by the Central Truckee Meadows Remediation District, the Golden Valley Aquifer Recharge Program, or the North Spanish Springs Floodplain Detention Facility. Please fax demands to Washoe County Utilities at (775) 328-3699.

- 5. Liens for delinquent garbage fees, if it be determined that the same has attached to said premises, pursuant to Nevada Revised Statutes Section 444.520.
- 6. Covenants, conditions and restrictions, as contained in a Deed recorded January 16, 1958, in Book 7, Page 413, as Document No. 382128, of Liens and Miscellaneous Records, Washoe County, Nevada; but omitting any covenants or restrictions, if any, but not limited to those based on race, color, religion, sex, sexual orientation, familial status, marital status, disability handicap, national origin, ancestry, or source of income as set forth in applicable state or federal laws, except to the extent that said covenant or restriction is permitted by applicable law.
- Easements, dedications, reservations, provisions, relinquishments, recitals, building set back lines, certificates, and any other matters as provided for or delineated on the Subdivision Tract Map No. 572 referenced in the legal description contained herein.

Reference is hereby made to said Plat for particulars. If one is not included herewith, one will be furnished upon request.

#### SCHEDULE B (Continued)

**NOTE:** This is preparatory to the issuance of an ALTA Extended 2006 Policy of Title Insurance. We have no knowledge of any fact which would preclude the issuance of said ALTA POLICY with Endorsements 9.10.06 and 116 attached.

There is located on said land *a Single Family Residence* designated as 3990 Churchill Drive, Washoe Valley, NEVADA.

#### EXHIBIT "A" Legal Description

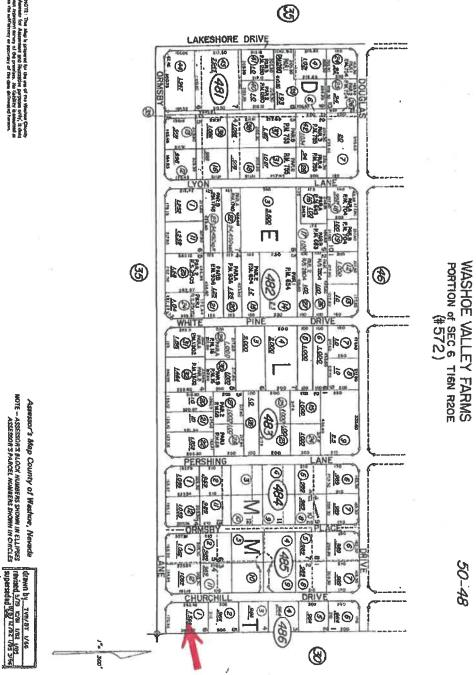
All that certain real property situate in the City of Reno, County of Washoe, State of NEVADA, described as follows:

Lot 6 in Block T, of WASHOE VALLEY FARMS, WASHOE COUNTY, NEVADA, according to the map thereof, filed in the office of the County Recorder of Washoe County, State of Nevada, on January 9, 1958, File No. 282770, Tract Map No. 572.

APN: 050-486-01

**End of Report** 

NGTE: The shap is proported to the ang of the Weekee Characty Answers: The Advancement and Rectificity paymoun outly, it chan not represent survey at the provinces. No Couldry is sensitive to the suffriences or spourcey of the dasg datasets of homon.



A.P. NO. 050-486-01 Escrow No. 2001-54613-CAC R.P.T.T. \$ -0-

WHEN RECORDED MAIL TO: Robert W. Patterson 3990 Churchill Drive Carson City, Nev. 89704

MAIL TAX STATEMENT TO: Same as above

#### **GRANT, BARGAIN and SALE DEED**

FOR A VALUABLE CONSIDERATION, receipt of which is hereby acknowledged,

Robert W. Patterson, a married man

do(es) hereby GRANT, BARGAIN and SELL to

Robert W. Patterson and Debra L. Patterson, husband and wife, as Joint Tenants

the real property situate in the County of Washoe, State of Nevada, described as follows:

Lot 6 in Block T of WASHOE VALLEY FARMS, WASHOE COUNTY, NEVADA, according to the map thereof, filed in the office of the County Recorder of Washoe County, State of Nevada, on January 9, 1958, File No. 282770, Tract Map No. 572.

TOGETHER with all tenements, hereditaments and appurtenances, including easements and water rights, if any, thereto belonging or appertaining, and any reversions, remainders, rents, issues or profits thereof.

Dated:


u 101 14

Robert W. Patterson

STATE OF NEVADA COUNTY OF Carson

This instrument was acknowledged before me on Robert W. Patterson.

Dochy Notary Public



DOC 22 2624907 12/04/2001 04:53 in:14.02

12/3/2001. by.



S. S. C. The Aread but and Fild in undervele have begrecht fonner WM2 lev Journage-1958 ed ermen gaart 1: Plobab 21::--Kreeselv frubaler burdtz Mer 222770 איל ג'דוטב אישע ג'דיאר איזיאיטיאיני איאנצעטב בטעידרי, איציאמטי the function of the second sec Mary rate of his for the court of markers, while of wants Pressing the furthing rate of this substitution was approved by the British and the substitution of the su Dort by the board of Reel Macandi Re-Jumere the control conners have heracomb set that Elund S. Parton Appropried and secondary this to day of giveness - 28 the Control 222770 Star sails . - Carline and the second s Alfadi: and so the substituted bands and the first first for the date and the first first first for the date and first first so that the substituted for the substituted foret for the substituted foret for the substituted for the subst the official Comparish have been approved by the State Parish Powerts and the Call Respires Co. of Newsca. Santa of Annual 24.0 0. But of Bearing water US.C. & B.L. Subscribed and soon of feel P. V. Millia Sterly of January 4.5 and another and and an and an and Ŀ

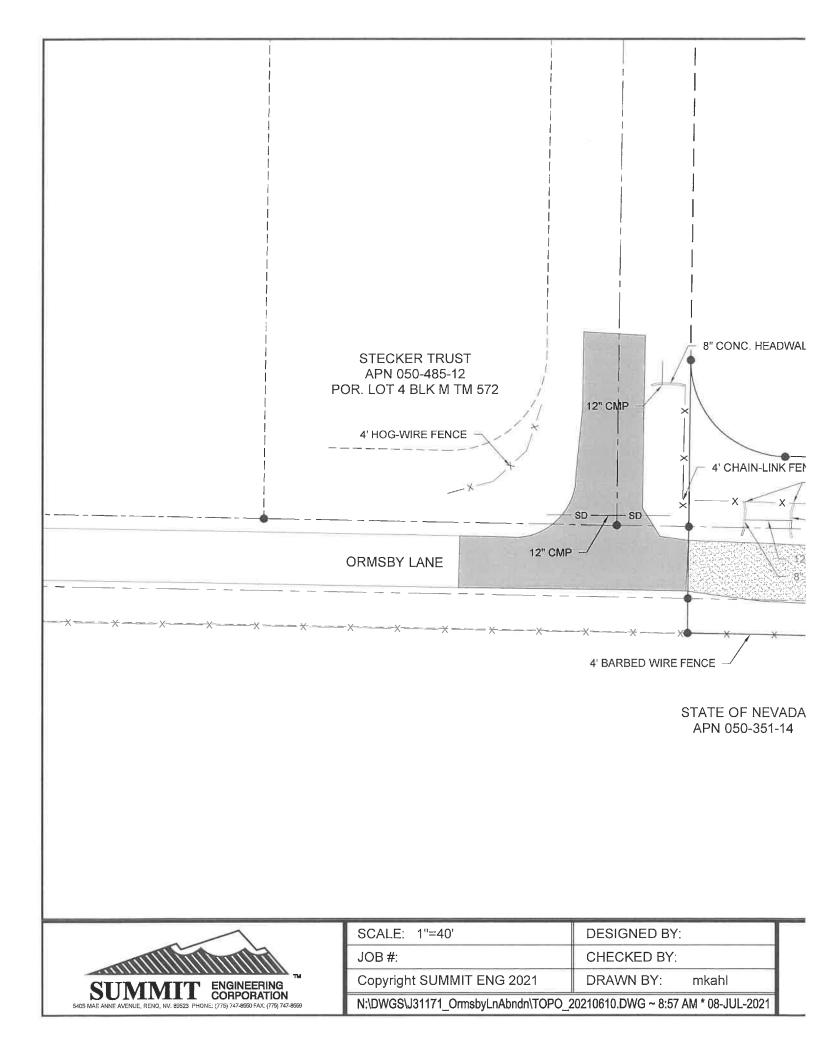
1

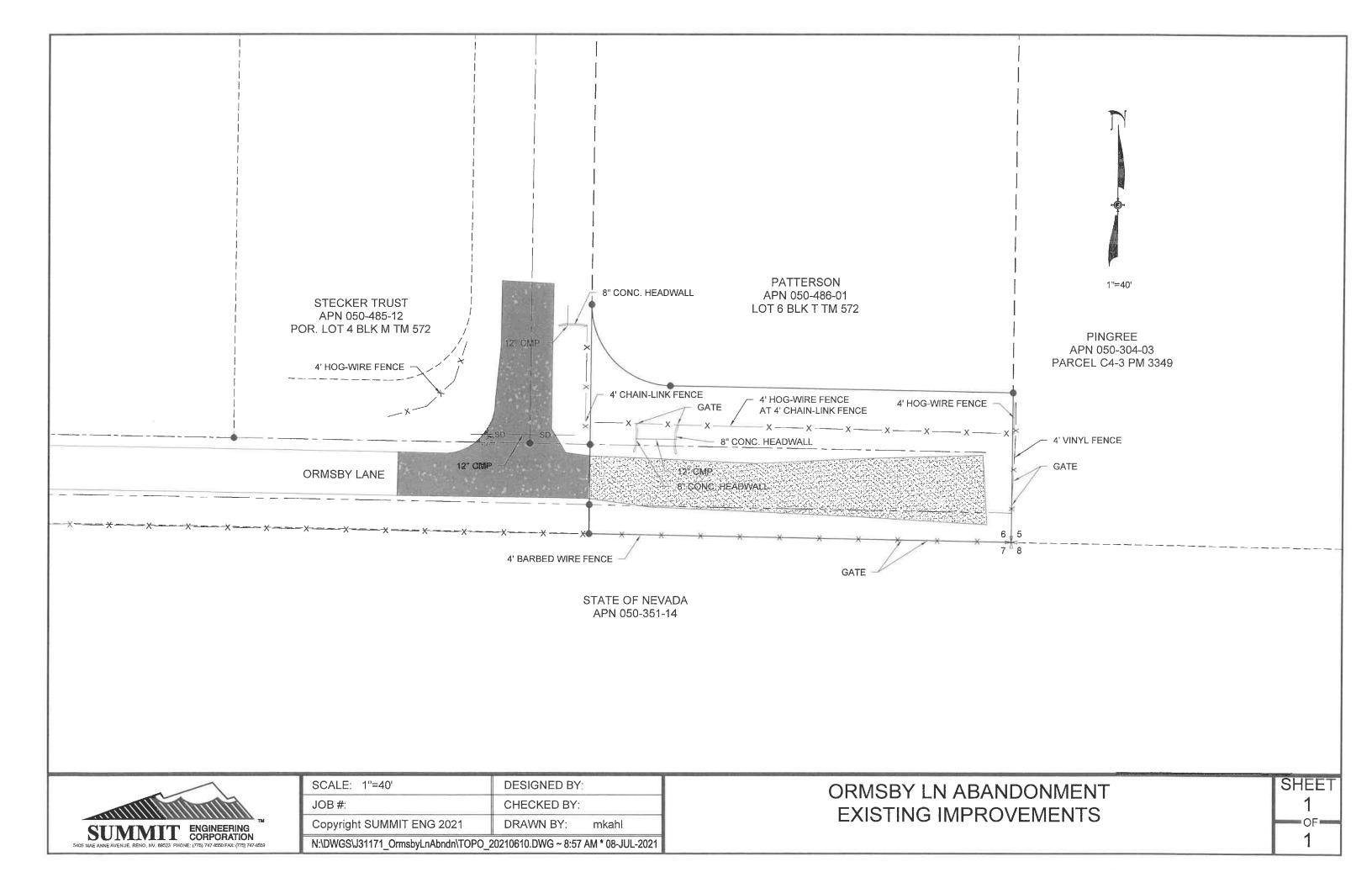
1

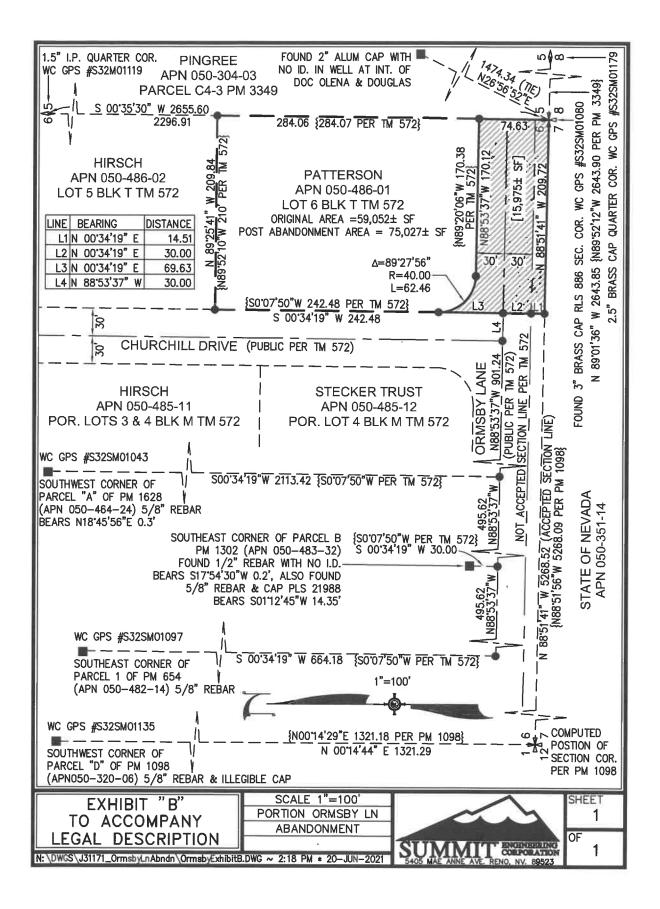
s	ant's	a 100.1420	11/24	6.0.1	m	2-12	, Er Wi		( #)		2.00	00.07.60 W	ABSWA	01 .11 111	31	6	ann -	-	serve	ų		540
	10 h	-	4		and the second	1442			А,		JELL.	ta	ALC: NO.	4 0	20.62	5	30	1110	, n	14692	کریلرج طالبان	
	1021	1424	arza -	1 × 1		100	*	2.92	2030			10110	B	1 1			¥		<i>0736</i>	2	ايطريخر ليرتثر	
	144 B	Conti		0 0			107507		Jaran U h			<b>,</b>	-+	29 50			9.519	+	01 XP	- and	۲. ۲	
	2001	-	V.mm	10 :			*			, ,		eJ.	3	6 -	2	ar	ħ	- and	¥ ن		17	1
	ar		h l	1 8					9 ,8780	_		,07559	1	0.8397	-		<i>9167</i>		0 #97#		2002	- 22
	1 H V 1		arue a	0			(1) 559		100			ч - ,8999	4	1977		ŧ	1352		1 9 10/318	-	10.	SCAL.
	Lui	K.mm	arun 3A	r	s 1	)[	नम	40	4,0,25,59	ا د		APAT	175/70	1 .49 E		é	07:597	N	1873H	3		-
	20.92	Sam 3	2020	1		16	,87367 4		,		16	,07307 19		.07.512 [4, 6		5	1750 6	31 1	-10 M			
1	pr	Ed Run		2 2	i <sup>yana</sup>	CANE	8745		,8750	, ,	DENE		+	,lorner	LANE		059	7	( <b>7</b> )))	-	n Maardoo 2 iy Litera	
	14×1	a ar		10 B			105300		A 1			arste	2i	,107 SEF		1	la Mar	3	,#*31#		jt.	
	A+61	-	Jam	- m	1					 }	AL L	- 1930	-	10 .4		n. 	*	7	0 N		Recently to a	
c	100	2 2	-	-wn		AN		10.	U Mrac,	-	. or	Ne see	A.	0.09314 0 1		1	'n		9 0	٩.,	51	
60		,aut		1952			יוורפו,		4 J 4	1	-	10515	+	100 I		1	N	- NO	,87367 V 2	· NA	-	
PLAN I	1.09	-	-	a 9 -			`		90 5	-	A	`	W.	6	-	t i	530	1	Same S	100 20	dsemen.	
" Hora		C.MU	38118 371 ,6214	at 11		10		_	4,0(25,59 ,930	77 -	6	्या श्रम (स्ट्रावर	- THE	.07 Fit 19 Ht	31		9365 9367	1	.1719 8 18	N X	conert.	
0.01	a Ris	a.11	10 M	5 01	,	Car.13,0		all and	₿Ъ*	3	107 20%	*	Bi	R	07 60 W	ł	.4 389	The second	9	21.90.0	Uhlify Ea 2'-20' An	-
2		,407	an -	1 K 2			-,0710-	_	10.00	1	5.0	·	10-00		S.C.	ŧ	٠	-	19517			100
	1.4	a and		0 8	eneral	000	R.	1	,ersei		-	,830	f	279-719		. <i>8</i> 7	STF D	in the second	N		- Indiates Delicates	
	2.01	ARC -	) am	0 0	1				0	5	31414	,07307	1	U h	100		W		- 00 SE	- Are	1	
		101		1 5	1	PERSNING	,075 W.		0 1		a zuna	4	3191	0.00 M	CYON	l.	8	-	0 .18387	Cafe Sau		
	2442	1111	are	0		PCK	`	and the	0	,		, arm	T	1,0930 1,0930 1		,8	. / 389-0-0-	f-	10 1000	Chistine		
	A. A.	Carter	ana ZAI		#3		.87.81	1	H. A. 55-6	<u></u>	16	.80.884	רקעני גרעני	182,697	30		m	THE NEW	-177.1EF	9 10	State & la	
	101	A S	,0000 10 10	A Z	1		iertet Ø		1	6	16	,ana		AL N	36	<u>,</u> 14	151	100	<i>,समार</i> प्	2		5
		,#54		1 2 8	)	F		-]	144	8		-930	1	17 17 17 17 17 17 17 17 17 17 17 17 17 1		l.		-	1970 ····	DATA	20088	88
	×.	ann e	5	10 8	1		la: ,07377	-		à				× .		100	369	19	6	CURVE	a hash	185
	0		J.#30	10 ×	)		10 Miles	No.	U 10359	, ,	1	,0/307	ſ	i.			5	1	69389 K J	1	4 44 8-10-1	
	A .	, , , 62 , 41	ь <u>н</u>	3910 9 V 1	1	a	رة - 1999 -	1	N N		OT	4	20.00	0		B	RP		1956	121	35358	52
	1 Q	,#¥44	,mutr	0		A	27317	-	6	, , ,		APRI-	Ţ	14114	][	70	37	· · · · · ·	יוניאן ארעראב ס	_		
77	الأريم	C mu	AHL.	ξ	1		.17.85	W	8	2		,a 10	Start B	arair	and a		ur .	Paar	03/12/3530	Y		
27 23 77 72 14	12	6	H. C. 25 .	W.				ISING	113785	-	H.85,0	1007P	A RES				E.	a.a.r.	të x	<u>.</u>	-	

ļ

# SITE PLAN







# SUPPORTING INFORMATION

#### EXHIBIT "A"

#### LEGAL DESCRIPTION OF PROPOSED ABANDONMENT OF A PORTION OF ORMSBY LANE ADJACENT TO APN 050-486-01

That portion of Ormsby Lane lying South of the South limits of Block T and East of the Southerly projection of the East right-of-way of Churchill Drive as shown on the Official Plat of Washoe Valley Farms, filed in the office of the County Recorder of Washoe County, State of Nevada, on January 9, 1958, File No. 282770, Tract Map No. 572, situate within the Southeast Quarter of Section 6, Township 16 North, Range 20 East, MDM, being more particularly described as follows:

Beginning at the Southeast corner of said Section 6 being monument by a 3" brass cap stamped RLS 886;

thence along the South boundary of said Section 6 North 88°51'41" West a distance of 209.72 feet to the intersection of Southerly projection of the East right-of-way of said Churchill Drive;

thence departing said South boundary and along said Southerly projection North 00°34'19" East a distance of 14.51 feet to a point on the purported South right-of-way of Ormsby Lane as shown on said Tract Map 572;

thence departing said purported South right-of-way and continuing along said Southerly projection North 00°34'19" East a distance of 30.00 feet to the intersection of the centerline of Ormsby Lane;

thence departing said centerline and continuing along said Southerly projection North 00°34'19" East a distance of 69.63 feet to a point on the East right-of-way of Churchill Drive;

thence departing said East righ-of-way and along the Northerly right-of-way of Ormsby Lane from a tangent which bears South 00°34'19" West, along a circular curve to the left with a radius of 40.00 feet and a central angle of 89°27'56" an arc length of 62.46 feet; thence South 88°53'37" East a distance of 170.12 feet to the intersection with the East boundary of said Section 6;

thence departing said Northerly right-of-way and along said East boundary South 00°35'30" West a distance of 74.63 feet to the Point of Beginning.

Said parcel contains an area of approximately 15,975 square feet.

Basis of Bearings: Nevada State Plane Coordinate System, West Zone (NAD83/94).

Description Prepared By: Ryan G. Cook, PLS 15224 Summit Engineering Corporation 5405 Mae Anne Ave. Reno, NV 89523 775-747-8550



N:\DWGS\J31171\_OrmsbyLnAbndn\OrmsbyExhibitA.docx

## **Ormsby Lane Abandonment**

**Christopher Pingree** 

3925 Doc Olena Ct. | 702-343-9040 | crpingree@gmail.com

06/07/2021

Washoe County Planning Dept.

#### **Dear Washoe County Planning Dept.:**

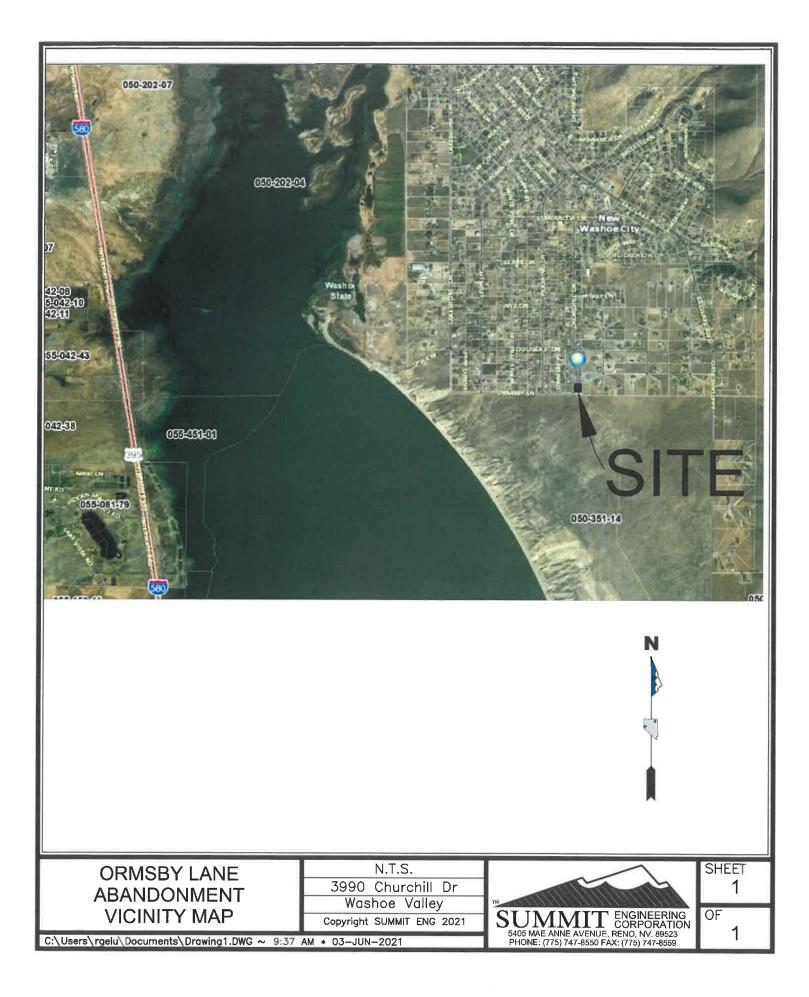
I am in support of the Ormsby Lane Abandonment Application in order to prevent the illegal dumping and long term unobserved parking/camping that has been a concern for the entire neighborhood including ourselves.

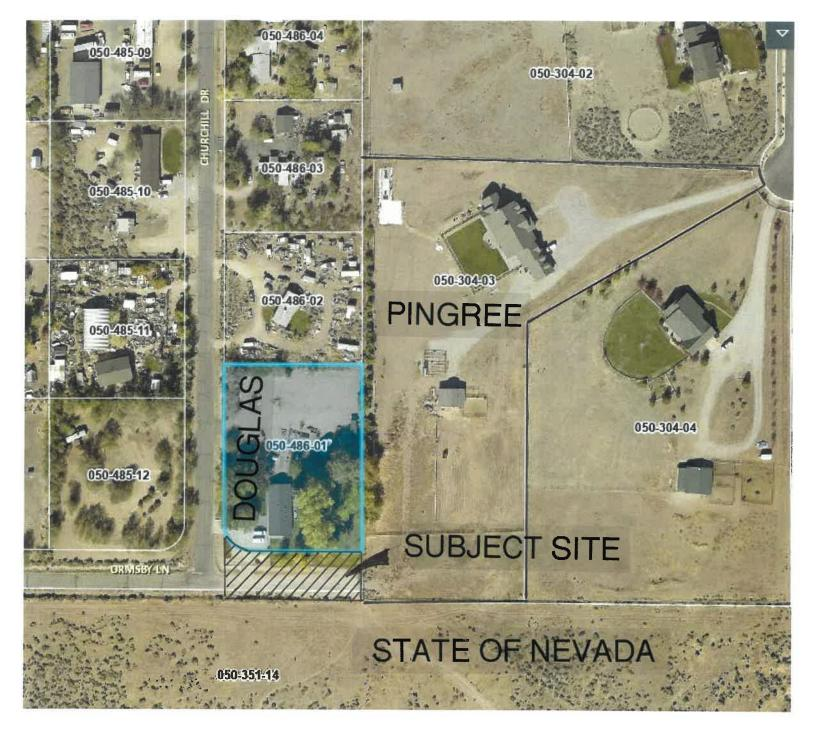
My property at 3925 Doc Olena Ct. is directly adjacent to the dead-end of Ormsby Lane on the south-west corner of my parcel, which directly effects my secondary access point to my property when unauthorized vehicles and trash are blocking the access gate.

Sincerely,

In Pige

**Christopher R. Pingree** 





# ORMSBY LANE ABANDONMENT

# **Ormsby Lane Abandonment**

**Christopher Pingree** 

3925 Doc Olena Ct. | 702-343-9040 | crpingree@gmail.com

06/07/2021

Washoe County Planning Dept.

#### Dear Washoe County Planning Dept.:

I am in support of the Ormsby Lane Abandonment Application in order to prevent the illegal dumping and long term unobserved parking/camping that has been a concern for the entire neighborhood including ourselves.

My property at 3925 Doc Olena Ct. is directly adjacent to the dead-end of Ormsby Lane on the south-west corner of my parcel, which directly effects my secondary access point to my property when unauthorized vehicles and trash are blocking the access gate.

Sincerely,

In Pige

**Christopher R. Pingree** 



### **INSTRUCTIONS AND CHECKLIST FOR STATE OWNED LANDS APPLICATION**

**Revised September 2019** 

REQUIRED APPLICATION FEES					
	As per NRS 322.110				
<u>N</u>	NEW APPLICATIONS AMENDMENTS *				
\$500	<b>Commercial Uses</b>		\$150	<b>Commercial Uses</b>	
\$300	Agricultural Uses		\$100	Agricultural Uses	
\$250	All Other Uses		\$75	All Other Uses	
Notes:	1. The required application fee i	s for f	iling purp	oses only.	
	2. * Includes amendments to:	•	Pending	Applications	
		•		authorized uses	

#### **Instructions:**

- On the <u>Application Form</u>, please check the appropriate fee box under either a new Application or an Amendment.
- Per NRS 322.110, the State Land Registrar shall charge a nonrefundable fee for the consideration of an application for the issuance of any lease, easement, permit, license or other authorization. The application fee must accompany the application in order to be processed.
- Per NRS 322.100, the Division of State Lands must charge a fee for the issuance of a Permit, License, or other Authorization in such an amount as the State Land Registrar determines to be reasonable based upon the fair market value of the use.
- Per NRS 322.060, the Division of State Lands must charge a fee for issuance of a lease or easement based upon the fair market value of the land.
- Upon determination that a project may be approved the Division of State Lands will issue the appropriate authorization (e.g. easement, permit, license, etc.) on a form approved by the attorney general's office. The authorization will contain necessary terms and conditions such as insurance requirements that must be agreed to by the applicant in writing before the project may proceed.
- Applicants may contact the Division of State Lands prior to application submittal for clarification of application procedures. Application must be complete, including necessary attachments, in order to be considered for processing. Incomplete applications will be returned and the project closed if additional information as requested by Division of State Lands staff is not received within 30 days of the request

or if the Division of State Lands has not been contacted to make other arrangements. If the project is closed, reapplication with appropriate fees will be required to have the project reconsidered.

# • Issuance of a permit by another federal, state or regulatory agency does not ensure that a permit can be issued by the Division of State Lands.

- Once the project is considered authorizable, Division of State Lands staff will request the required annual fees and the necessary insurance documents as referenced below. If these items are not received as requested within 30 business days of the request, or if the Division of State Lands has not been contacted to make other arrangements, the application will be returned and the project closed. If the project is closed, reapplication with appropriate fees will be required to continue the process.
- A certificate of liability insurance and policy endorsement naming the State of Nevada as additionally insured is required prior to a permit being issued. Maintaining insurance coverage for the term of the permit is also required. Minimum liability amounts vary by use and start at ONE MILLION DOLLARS (\$1,000,000.00).
- There is a new, required checklist associated with this application that must be submitted as part of the application package in order for NDSL to consider the application complete.

#### **Required Attachments and Formats:**

- Applications for easements, leases and some other documents must have a complete surveyed legal description, wet-stamped and signed by a surveyor licensed in Nevada, and a map stamped and signed by the surveyor.
- Metes and bounds descriptions must contain the name & address of the person who prepared the description per NRS 111.312. These must be in a format capable of being attached as an exhibit to a legal document and accepted by the county recorder. (See NRS 247.110 and NRS 111.312.) No color on exhibit documents, one-inch margins around all documents, no type smaller than 10 point Times New Roman font, 8½ x 11 format preferred.
- Do not mark the maps "exhibit." The project name must appear on the legal description and the maps.
- Please attach copies of any application filed with or permits received from any other agency.
- You may be asked to provide a current appraisal or market data for the property.
- You must submit ONE (1) original packet including: completed application, site plan and any other attachments. If you intend to submit site plans that are larger than 11" x 17", please only submit ONE (1) large plan, but you may be asked to provide additional information or copies.
- The non-refundable application fee must be received with the application packet per NRS 322.110.

#### **Application Form:**

For assistance with completing the application, refer to the checklist and instructions below as numbered accordingly to the items on the application.

- 1. Application Number: Leave blank. For Division of State Lands use only.
- 2. Date: Enter Current Date.
- 3. Name of Applicant: Complete the name of applicant exactly as you wish it to appear on the legal document to be issued by State Lands. This will be the "Grantee".
- 4. Contact Information: Please include a project contact person's name and information including mailing address, phone number, fax, email address and two business cards, if available. We need the name and title of the person who will be signing the document on behalf of the grantee. In the case of an agent acting on behalf of an owner, corporation or other business entity; please include a copy of the corporate resolution or other document giving that person the authority to sign on behalf of the organization. The person signing must have the authority to bind the grantee to the indemnity and liability requirements.
- 5. Project Location: A current Assessor's Parcel Number <u>must</u> be entered, along with the physical (street) address of the parcel. The Public Land Survey System (PLSS) description is also required. (i.e. NWSW Section 6, Township 30 North, Range 35 East) Note: A copy of the current assessor's parcel map and a project location map must be included with the application packet.

NW NW
6
14 North
18 East

- 6. **Project Summary:** In the space provided, please write a short narrative summary of the project describing the location, intended use, any structure or improvements, and any disturbance including removal or fill of material. Discuss the impacts of your proposal and actions to mitigate negative impacts. Please provide the <u>official name</u> of the project that you wish us to assign to the file. Provide an original engineered site plan which must be accurate, to scale and show appropriate detail. Attach any additional supporting documentation as needed.
- 7. Notifications: This is to enable the Division of State Lands to send a request for review and comment to all abutting property owners. Please give complete names and mailing addresses for the following:
  - a. Owners of adjacent or abutting parcels and Assessor's parcel numbers (found on county assessor's website).
  - b. Governmental bodies. Local governmental jurisdiction.
  - c. Additional notification may be required on a case by case basis.

- 8. **Proposed Start and Completion Dates:** Enter the date for which the final state land document is requested and the proposed project completion date. All applications are sent out for a mandatory 30 day review and comment period to other state agencies. Allow a minimum of 120 days for processing permits and authorizations. Allow a minimum of 6 months for processing leases and easements. (Leases must be approved by the Board of Examiners & the Interim Finance Committee, a minimal 90 day process.)
- 9. **Project Completion**. Specify if any portion of this project for which authorization is being sought has been completed. (installed, constructed).
- 10. Additional Authorizations. Specify and submit all authorizations which may have been issued for this project by any agency, including but not limited to, federal, state, local governing entities.
- 11. Denial of Project. Specify if this project or any portion thereof has been denied by any agency.
- 12. Additional Remarks: Use additional sheets, if needed.
- 13. **Recreational Purposes Disclaimer:** Indicate whether this application is for Recreational Use. A recreational purpose may include, but is not limited to: trails, private piers, boat ramps, mooring buoys, boat houses, swim floats or recreational dredging. NRS 322.1003 requires that the child support declaration on Page 4 must be filled out and signed only if the application is made by an individual for a recreational use.
- 14. Applicant name and signature. If the application is for Recreational Purposes by an individual, an applicant representative (i.e. consultant) <u>cannot</u> sign the application due to the requirements of NRS 322.1003.

#### **New for November 2021 Resubmission**



STATE OF NEVADA Department of Conservation & Natural Resources Steve Sisolak, Governor Bradley Crowell, Director Charles C. Donohue, Administrator

#### APPLICATION FOR AUTHORIZATION TO USE STATE OWNED LANDS

	REQUIRED APPLICATION FEES					
	As per NRS 322.110					
	NEW APPLICATIONS AMENDMENTS *					
	\$500	Commercial Uses		\$150	Commercial Uses	
	\$300	Agricultural Uses		\$100	Agricultural Uses	
X	\$250	All Other Uses		\$75	All Other Uses	
	\$10	Recreational Dredging				
	Notes: 1. The required application fee is for filing purposes only.					
	2. * Includes amendments to:  • Pending Applications					
		• Existing authorized uses				

1.	Application Numl (Assigned by Divis			2.	Date:	Octob	per 23, 2021	
3.	Name of Applicant:		Robert Patterson					
4.	Contact Informat	ion:	Summit Engineering Corporation					
	Na	me:	Thomas H. Gallagher, P.E., P.L.S.					
	Mailing Addr	ess:	5405 Mae Anne Avenue	5405 Mae Anne Avenue				
	City, State, Zip C	ode	Reno, Nevada 89523					
	Telephone Number:		(775) 750-8803					
	Fax Number:		(775 747-8559					
	Email Address:		tom@summitnv.com					
5.	- Location of proposed use:							
	Assessor's		0.054.44					Washoe Valley
	Parcel Number:		50-351-14	PLSS Location:	tion:	Subdivision:	Farms	
	Physical Address:	Or	msby Lane				Section:	Section 7
	City:	W	ashoe County				Township:	T16N
	County:	N	/ashoe				Range:	R20E

6. Use add	intended use, any structumaterial. Submit ONE addition to one copy fobelow. Drawings should	y of the proposed use in narrative and on drawing, in tres or improvements, and any disturbance including (1) original and FOUR (4) copies of the narrative r each of the adjacent or interested property own d be accurate, to scale and show appropriate detail. I descriptions are required). y.	g removal or fill of e and drawings in ners listed in Item #7
	Project is the result of an aban	donment application for a dead end portion Ormsby Lane adja	contin the continuit
	property to limit ongoing overn The project will relocate existir	ight parking and dumping ng vehicle and pedestrian access to the park and add parking f existing fencing and add new fencing as shown on attached exi	or day use vehicles.
7.	Names and Mailing Ad	dresses for Notifications:	
	Robert and Debra Patterson 3990 Churchill Drive Washoe County, Nevada 89	- Applicant	
	Christopher Pingree - Adjac 3925 Doc Olena Court Washoe Valley, Nevada 89		
8.	Proposed Start Date: December 2021	Proposed Completion Date: July 2022	
9.	Has any portion of the If "yes", explain in rem	project for which authorization is sought been co arks below.	ompleted?

#### **New for November 2021 Resubmission**

10.	List and submit copies of authorizations issued by any agencies, including but not limited to, federal, state, local, governing entities that have approved of the project. Project is currently under review by Washoe County, Nevada. The abandonment application has been submitted and must be approved by Washoe County Planning Commission and Washoe County Commission. Approval is anticipated in late 2021 or early 2022.
11.	Has any agency denied approval for the activity or any portion thereof described herein? If "yes", explain in remarks below. No
12.	Additional Remarks:
13.	Is this application for a recreational purpose?
	□ Yes (If "Yes," attach required statement as described below)
	X No
	Pursuant to NRS 322.1003, an applicant for a permit, license or other authorization to use state land or state facilities for a recreational purpose shall, if the permit, license or other authorization does not expire less than six (6) months after it is issued, submit to the State Land Registrar the statement prescribed by the Welfare Division of the Department of Human Resources pursuant to NRS 425.520. The statement must be completed and signed by the applicant. The statement must be attached to this application
14.	Application is hereby made for a permit or permits to authorize the activities described herein. I certify that I am familiar with the information contained in this application, and that to the best of my knowledge and belief such information is true, complete and accurate. I further certify that I possess the authority to undertake the proposed activity.
	Robert Patterson Name of Applicant (Print) Signature of Applicant

#### DECLARATORY STATEMENT BY APPLICANT FOR A DIVISION OF STATE LAND'S PERMIT, LICENSE OR OTHER AUTHORIZATION TO USE STATE LAND FOR A RECREATIONAL PURPOSE PURSUANT TO NRS 322.1003 AND NRS 425.520

Please mark the appropriate response:

- I am not subject to a court order for the support of a child
- □ I am subject to a court order for the support of one or more children and am in compliance with the order or am in compliance with a plan approved by the district attorney or other public agency enforcing the order for the repayment of the amount owned pursuant to the order, or
- □ I am subject to a court order for the support of one or more children and am <u>not</u> in compliance with the order or a plan approved by the district attorney or other public agency enforcing the order for the repayment of the amount owed pursuant to the order.

Failure to mark one (1) of the three (3) will result in denial of the application.

Robert Patterson

Name of Applicant (print)

Signature of Applicant

October 28, 2021	
Date	

### NEVADA DIVISION OF STATE LANDS APPLICATION CHECKLIST

### THIS CHECKLIST IS REQUIRED TO BE ATTACHED AND SUBMITTED WITH THE APPLICATION

(Submit ONE (1) copy of this checklist with the application)

APPLICANT NAME:	Robert Patterson		
ASSESSOR'S PARCEL NUMBER (APN):	050-486-01 Robert Pattersom 050-351-14 State of Nevada		
DATE OF APPLICATION:	October 28, 2021		
APPLICANT (check below)	AGENCY REVIEW	INFORMATION REQUIRED FOR ALL APPLICATIONS	
		Has the correct application fee been submitted?	
х		Is there adequate contact and billing information? Addresses and phone numbers?	
Х		Is the APN and physical address included?	
x		Is the application summary information adequate? If it is a complex project (pier modification, buoy field expansion, dredging, river application) is there an acceptable and detailed project description/methodology included?	
Х		Is the notification section filled out?	
Х		Are the application and declaratory statements signed by all permittees?	
		SITE PLAN & LEGAL DESCRIPTION	
Х		Is a copy of the current Assessor's Parcel Map (APN) included?	
		For Authorizations:	
Х		ONE (1) site plan depicting activity area	
		Engineered Construction Plans if applicable. Construction plans must be signed and stamped by a professional engineer. (A completed metes and bounds legal description may be used instead; see below)	
		For Easements or Licenses:	
		Is there a complete and accurate metes and bounds legal description?	
		Is there a complete map of the legal description?	
		Are both the legal description and the map signed and stamped by a Nevada licensed surveyor?	

I understand that additional information may be requested during the application review process.

Signature of person preparing the application

October 23, 2021 Date

#### EXHIBIT "A"

#### LEGAL DESCRIPTION OF PROPOSED ABANDONMENT OF A PORTION OF ORMSBY LANE ADJACENT TO APN 050-486-01

That portion of Ormsby Lane lying South of the South limits of Block T and East of the Southerly projection of the East right-of-way of Churchill Drive as shown on the Official Plat of Washoe Valley Farms, filed in the office of the County Recorder of Washoe County, State of Nevada, on January 9, 1958, File No. 282770, Tract Map No. 572, situate within the Southeast Quarter of Section 6, Township 16 North, Range 20 East, MDM, being more particularly described as follows:

Beginning at the Southeast corner of said Section 6 being monumented by a 3" brass cap stamped RLS 886;

thence along the South boundary of said Section 6 North 88°51'41" West a distance of 209.72 feet to the intersection of Southerly projection of the East right-of-way of said Churchill Drive;

thence departing said South boundary and along said Southerly projection North 00°34'19" East a distance of 14.51 feet to a point on the purported South right-of-way of Ormsby Lane as shown on said Tract Map 572;

thence departing said purported South right-of-way and continuing along said Southerly projection North 00°34'19" East a distance of 30.00 feet to the intersection of the centerline of Ormsby Lane;

thence departing said centerline and continuing along said Southerly projection North 00°34'19" East a distance of 69.63 feet to a point on the East right-of-way of Churchill Drive;

thence departing said East right-of-way and along the Northerly right-of-way of Ormsby Lane from a tangent which bears South 00°34'19" West, along a circular curve to the left with a radius of 40.00 feet and a central angle of 89°27'56" an arc length of 62.46 feet; thence South 88°53'37" East a distance of 170.12 feet to the intersection with the East boundary of said Section 6;

thence departing said Northerly right-of-way and along said East boundary South 00°35'30" West a distance of 74.63 feet to the Point of Beginning.

Said parcel contains an area of approximately 15,975 square feet.

Basis of Bearings: Nevada State Plane Coordinate System, West Zone (NAD83/94).

Description Prepared By: Ryan G. Cook, PLS 15224 Summit Engineering Corporation 5405 Mae Anne Ave. Reno, NV 89523 775-747-8550



N:\DWGS\J31171\_OrmsbyLnAbndn\OrmsbyExhibitA.docx

