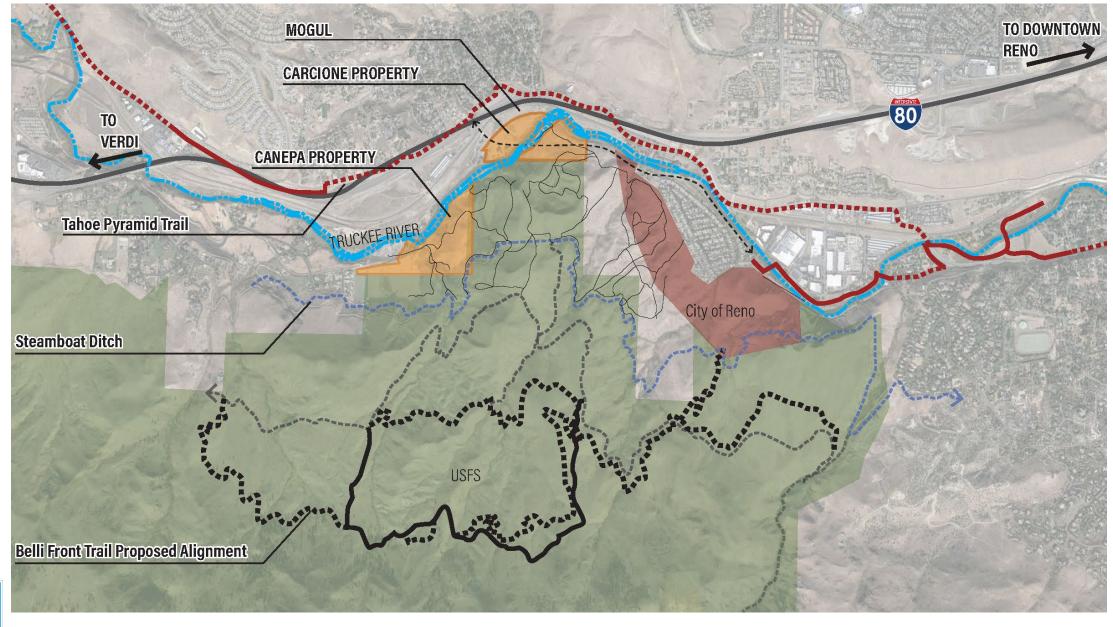


Regional Context



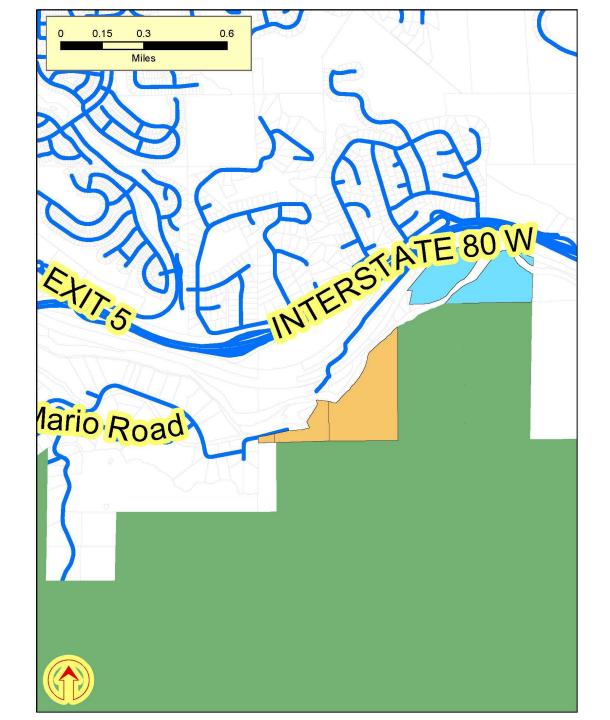


Carcione and Canepa Recreation Access Plan

Intro...

- Canepa Ranch acquired in 1997 and 2002
- One parcel that is part of Canepa Ranch is coowned by Washoe County and the Nevada Division of Wildlife (NDOW)
- Carcione Open Space acquired in 2008 and 2015
- 2010 Verdi Area Plan identifies a proposed trailhead on the Canepa Ranch property
- 2019 Regional Parks and Open Space Master Plan also identifies a proposed trailhead on the Canepa Ranch property





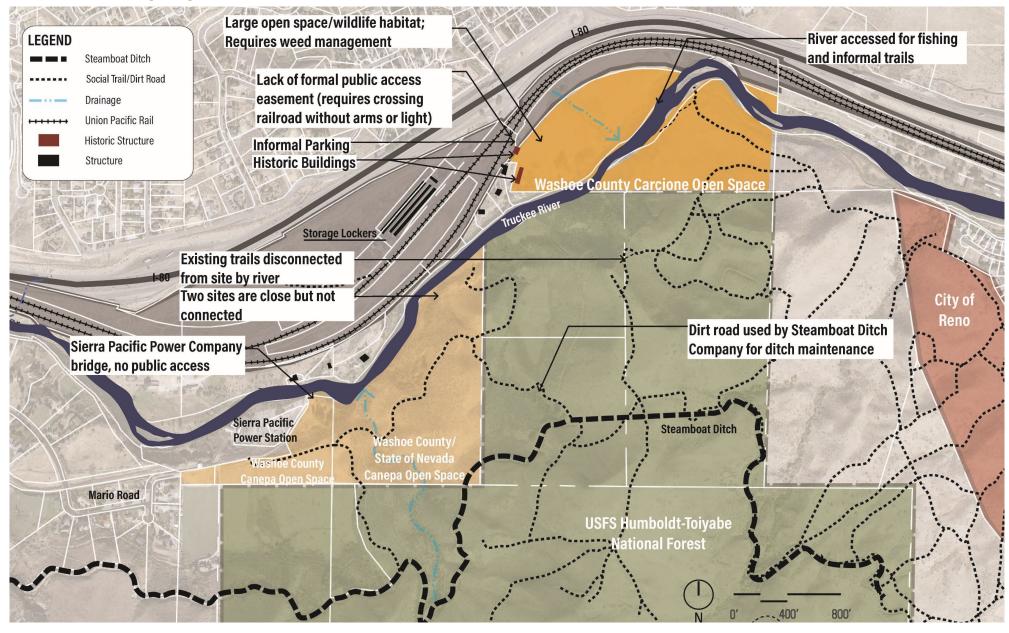
- Improve public access to county owned parcels
- Improve frontcountry and Truckee River access
- Improve backcountry access to the Sierra
- Connect to existing and future trails
- Connect users to the site's history and natural resources
- Manage visitor use
- Improve public safety and ADA accessibility
- Protect and conserve natural and historical resources







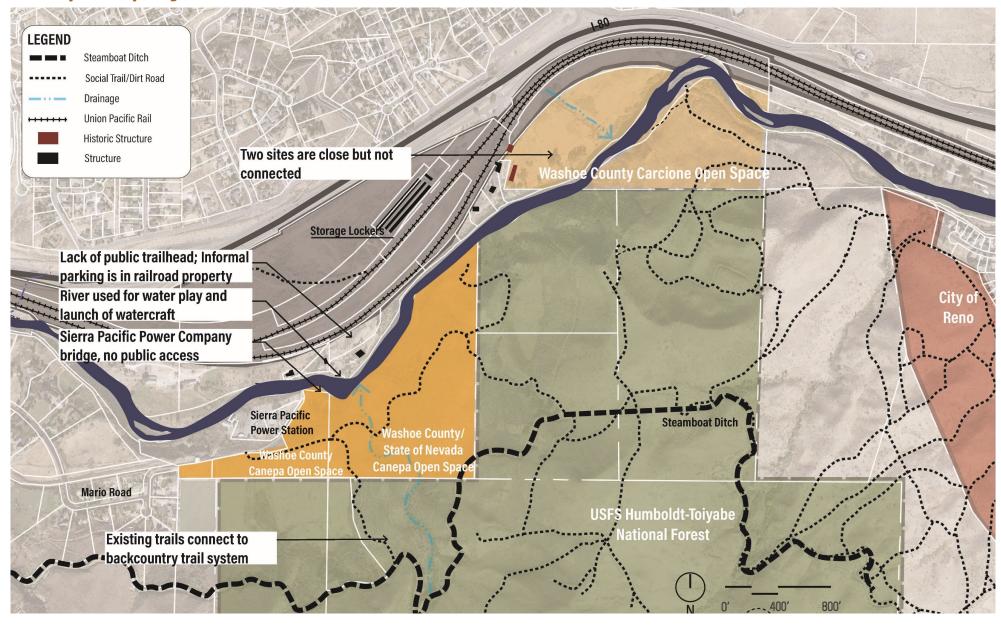
Site Analysis – Carcione Property





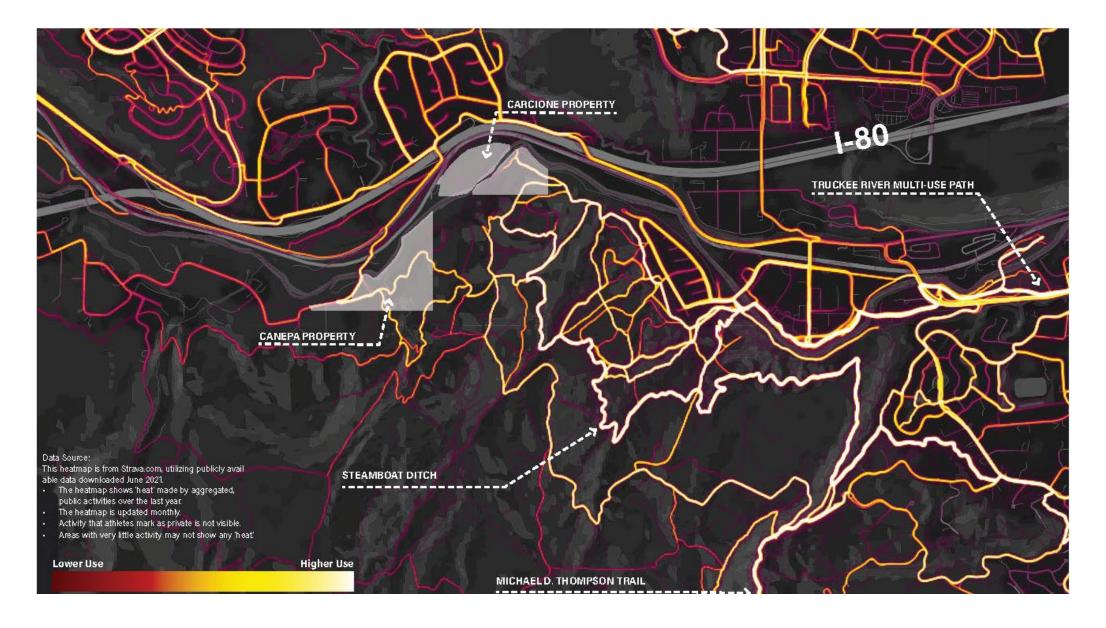


Site Analysis – Canepa Property



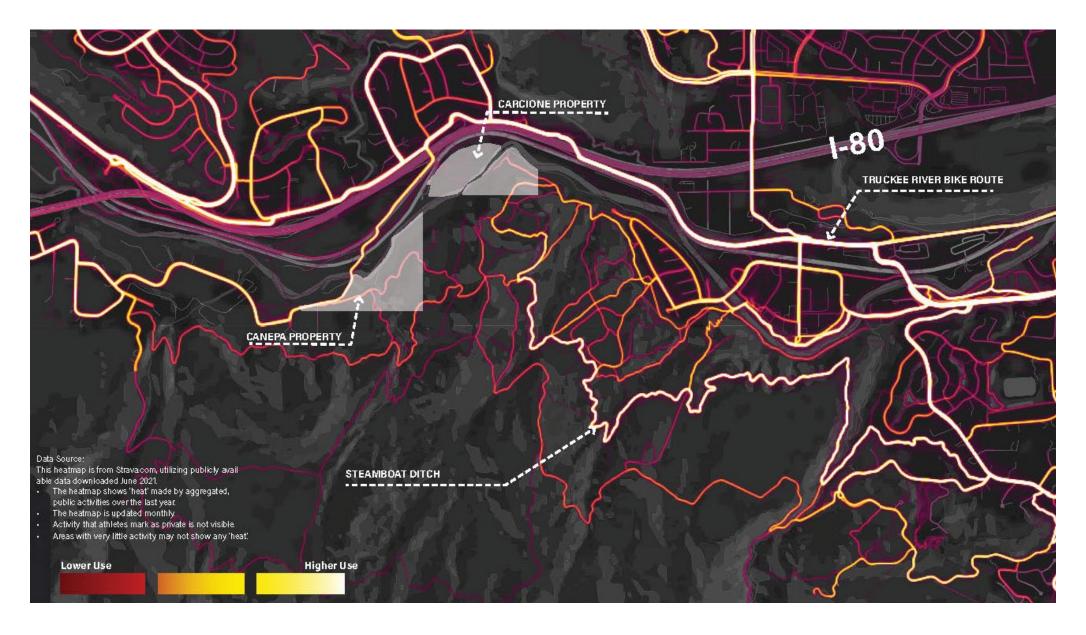


Walking Heat Map



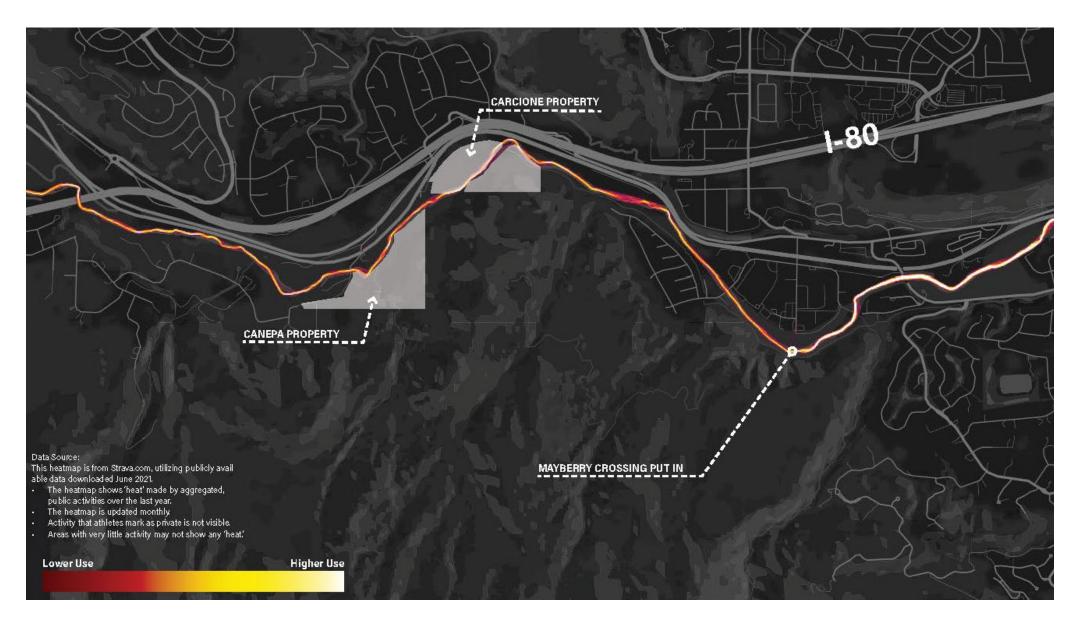


Bicycling Heat Map





Water Activity Heat Map





Program Elements – Parking and Access

- Vehicular access and parking are proposed on both the Canepa and Carcione properties to allow for ease of use and circulation. An appropriate number of ADA parking stalls shall be included at each trailhead parking area.
- Vehicular access is proposed off the Mogul exit for the Carcione property with a required Crossing Agreement with Union Pacific Railroad (UPR) to cross the railroad tracks.
- Vehicular access is proposed at the end of Dori Bell Lane for the Canepa property. Dori Bell Lane ends at County property and public access will continue onto the adjacent county parcels.











Carcione and Canepa Recreation Access Plan

Program Elements – Trailhead Amenities

- Restrooms
- Map kiosks
- Directional/wayfinding signage
- Rules and regulations signage
- Interpretive signage
- Trash receptacles
- Dog waste station
- Seating
- Shade (trees and/or structure)











Carcione and Canepa Recreation Access Plan

Program Elements – Frontcountry Trails

- Frontcountry trails are trails close to access roads and amenities such as running water and bathrooms.
- Trail tread between 6-10 feet wide and the surface is generally smooth.
- The frontcountry trails on these properties are proposed to have day use trails and loop trails, along with interpretive elements such as signage to explain elements of the site.











Carcione and Canepa Recreation Access Plan

Program Elements – Backcountry Access

- Provide non-motorized regional connections to new and future backcountry trails on Forest Service land with improved wayfinding for hikers, runners, bicyclists, and equestrians.
- Single lane trail tread between 18"-36" wide.











Carcione and Canepa Recreation Access Plan

Program Elements – Cultural Resource Protection

- The Avansino Family Ranch House is proposed to remain and proposed to follow the recommendations of the previously prepared Mothball Plan & Targeted Condition Assessment.
- Educational signage is proposed to be included in the final design and implementation of the recreation access plan.
- Measures should be taken to reduce opportunities for dumping and vandalism which include construction of gates and fencing to limit vehicle access to the parking areas only.











Carcione and Canepa Recreation Access Plan

Program Elements – Truckee River Access

- ADA access is proposed to be provided to the river in key locations.
- ADA access is proposed to be provided to the proposed bridge crossing the Truckee River.
- Informal access is proposed to be maintained along the river edge for fishing.
- There is an opportunity for a non motorized watercraft put in/take out at both properties accessing the Truckee River.











Carcione and Canepa Recreation Access Plan

Vegetation Management



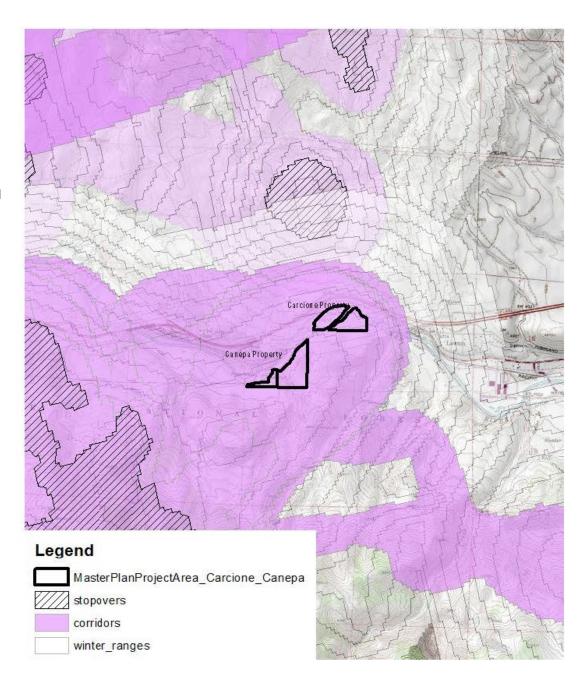


Mule Deer Habitat

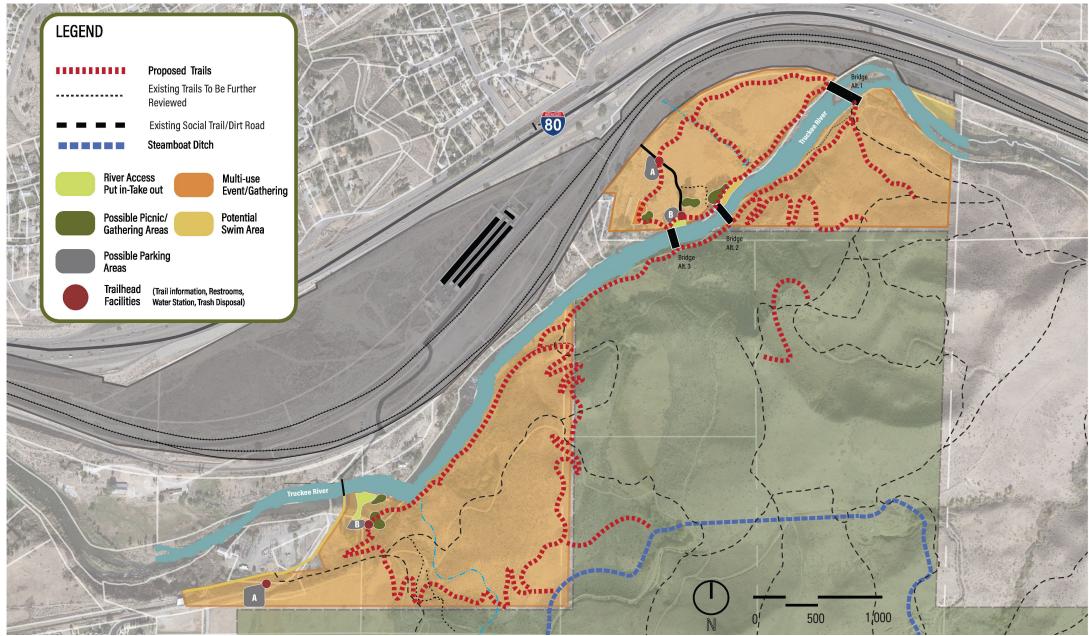
The plans shown in this document have been developed with input from NDOW to protect the mule deer habitat and will not impede migration with limited roads and fences throughout the properties. At a minimum it is recommended that dogs be required to be on leashes on all public lands during the winter mule deer migration (December 1 - March 30).







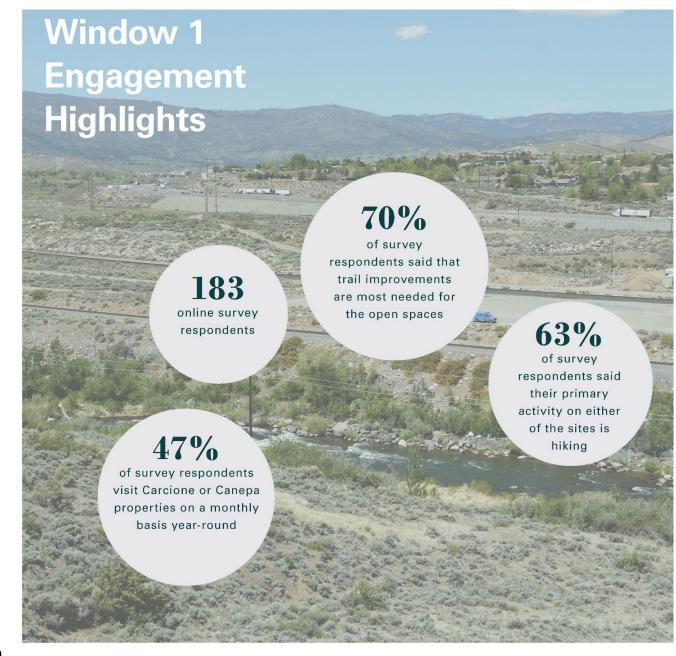
First Public Engagement Window



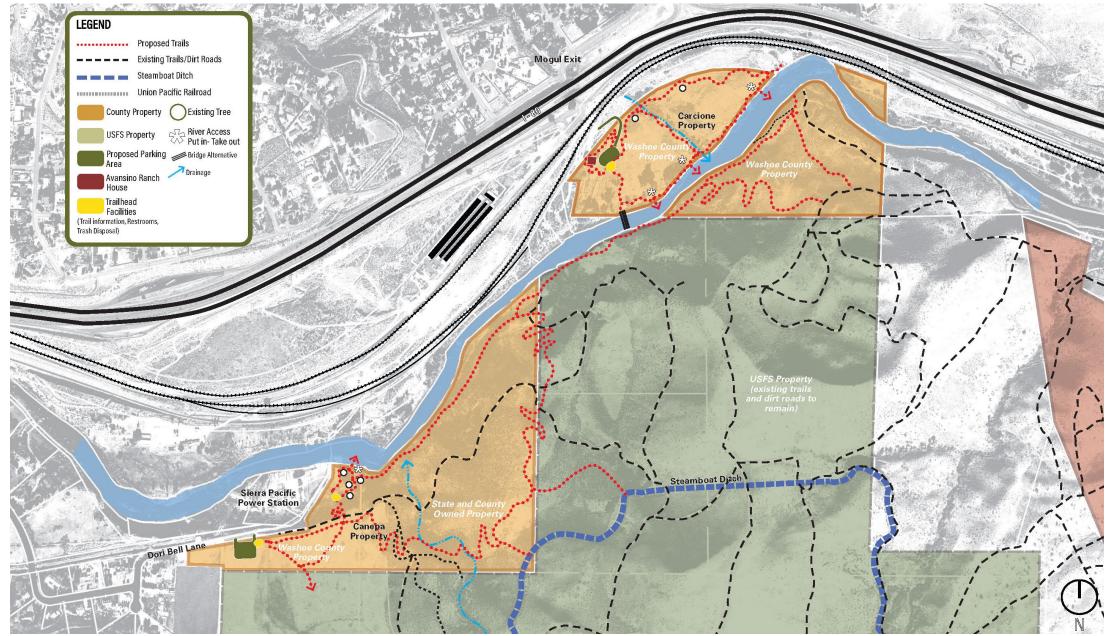


First Public Engagement Window

- Public Webinar Sept. 9, 2021
- Public Online Survey
 Sept. 10 to Nov. 1, 2021



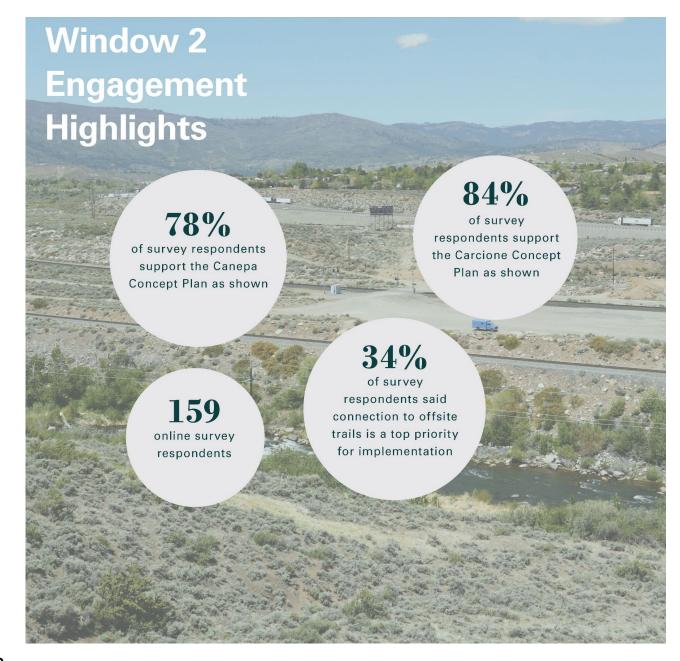
Second Public Engagement Window





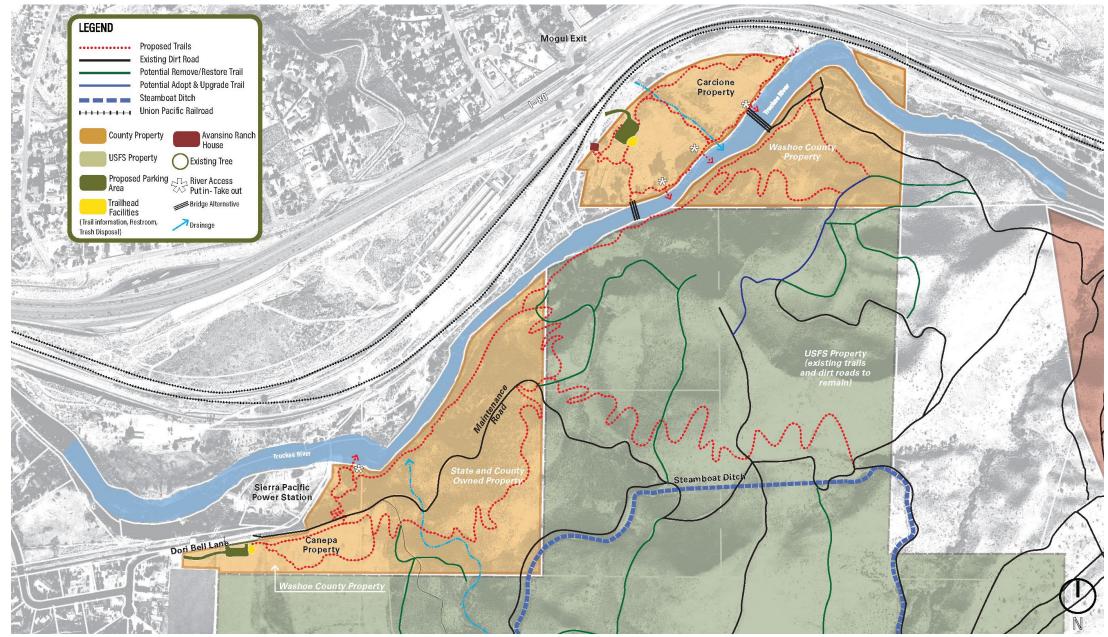
Second Public Engagement Window

- Public Webinar Dec. 9, 2021
- Public Online Survey
 Dec. 10, 2021 to Jan. 18, 2022
- Additional neighborhood feedback
- Washoe County Staff attended a meeting with the Belli Ranch Estates HOA on Jan. 25, 2022
- The plan was also shared by county staff at the West Truckee Meadows/Verdi Township Citizen Advisory Board Meeting on Jan. 18, 2022



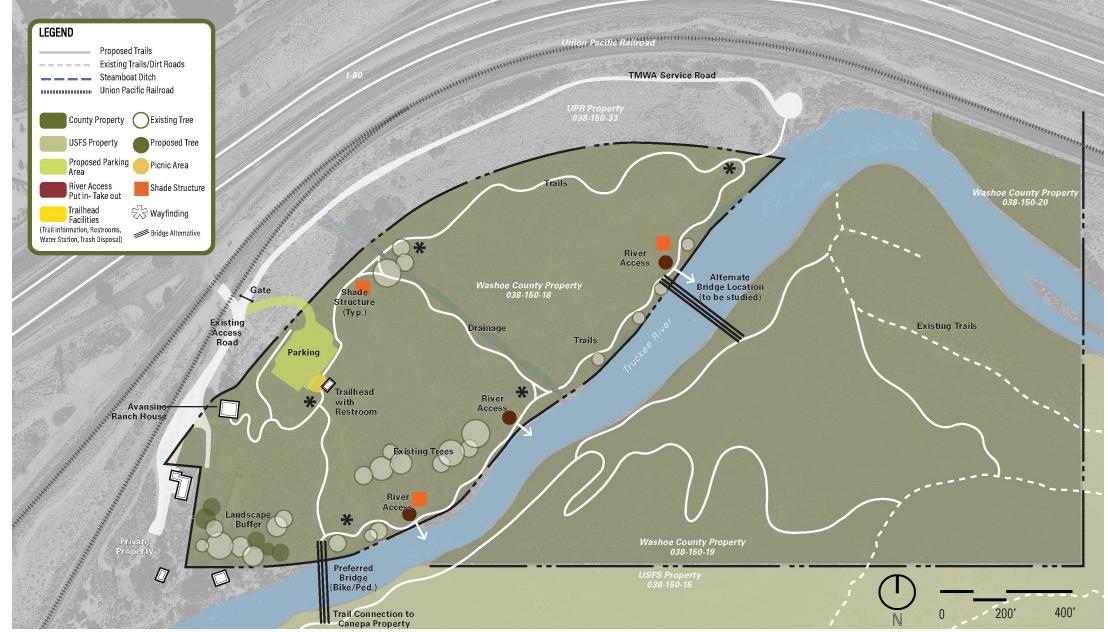


Preferred Concept Plans



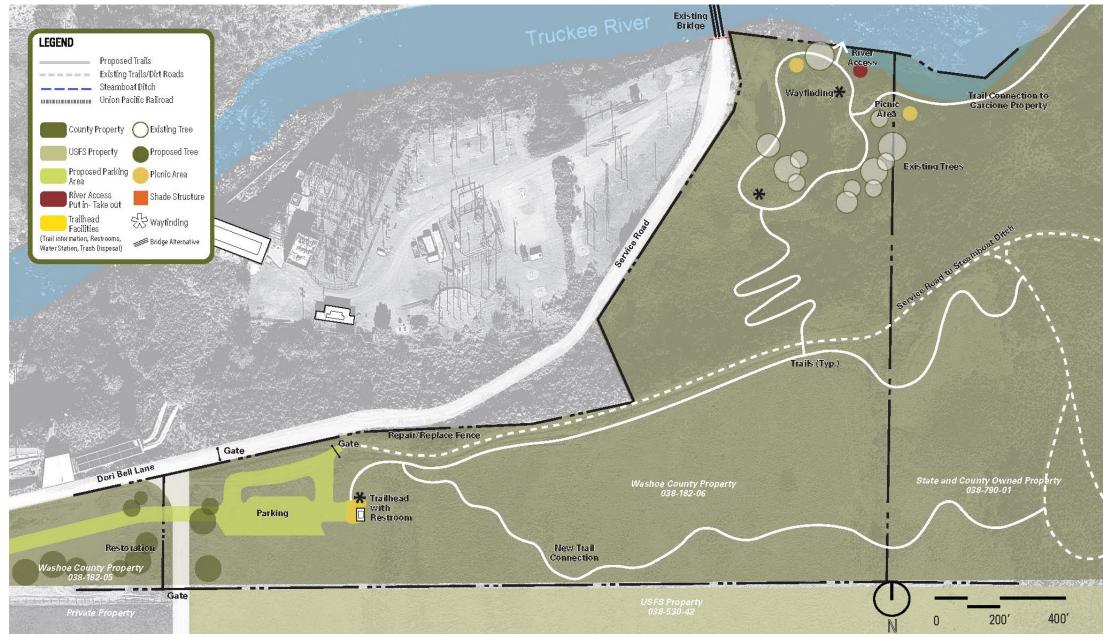


Preferred Concept Plans – Carcione Property



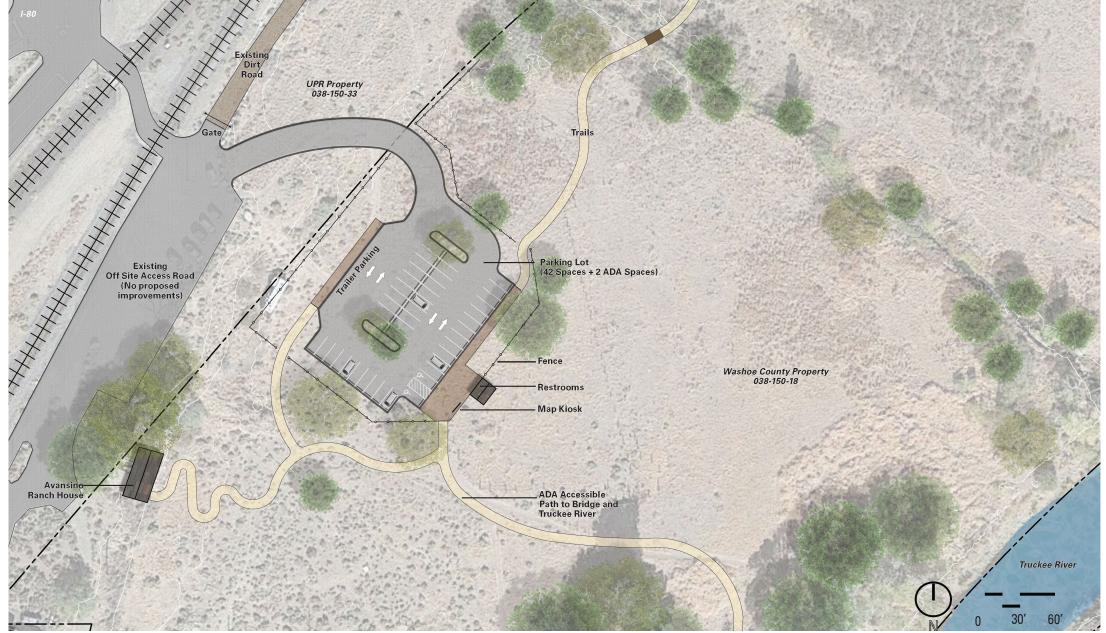


Preferred Concept Plans – Canepa Property





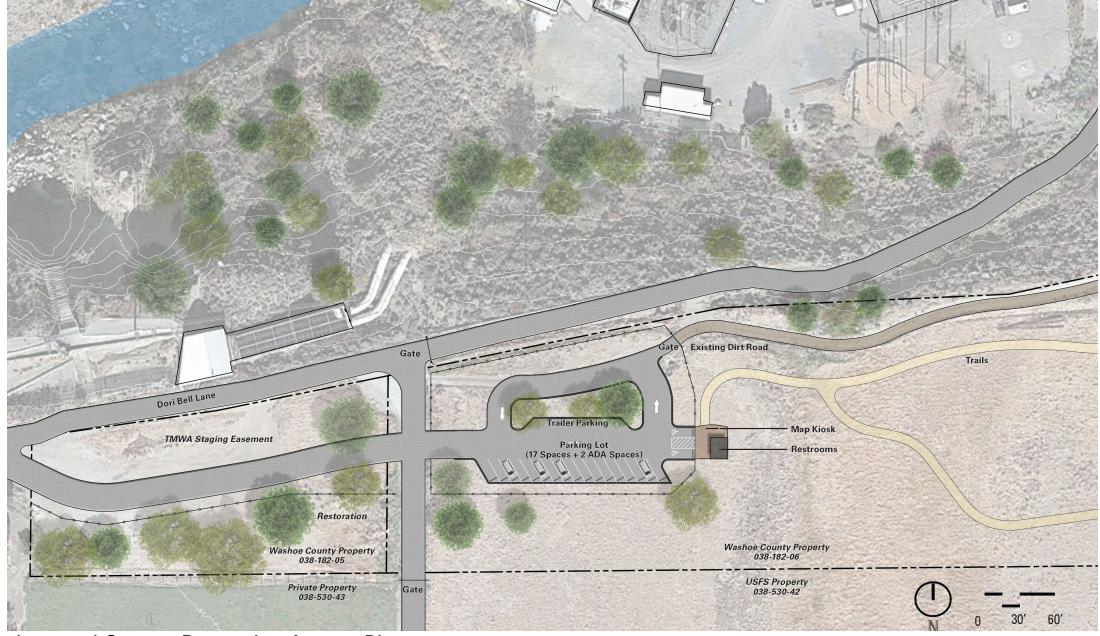
Preferred Concept Plans





Carcione and Canepa Recreation Access Plan

Preferred Concept Plans





Carcione and Canepa Recreation Access Plan

Next Steps

- Approval by the Washoe County Regional Parks and Open Space Commission
- Funding Sources
- NEPA
- Survey Work including a boundary survey, title report, verifying all easements, and conducting a field survey showing topography, structures, utilities, vegetation, and other pertinent information.
- Geotechnical Investigation in the locations for any new structures including bridges and restroom buildings.
- Hydrology Studies to review and study all drainages, soils, flood zones, riverbank and channels, FEMA flood zones.
- Comply with traffic, emergency management, and Truckee Meadows Fire Protection District requirements.
- Recommendations for ranger presence to address illegal activities and homeless encampments.





Acknowledgments

Washoe County

Sophia Kirschenman, Park Planner

Joanne Lowden, Natural Resource Planner

Colleen Wallace-Barnum, Parks Operations Superintendent

Eric Crump – Operations Division Director

Stakeholders

Mogul Neighborhood Association: Paul MacNeilage, Emanuela Heller-MacNeilage, Ron

Kaminkow, and Lori Leonard

Other Local Residents: Randy Mezger, Lori Bellis, and Lori Canepa-Bomberger, and Fred Reid

Nevada Department of Wildlife: Alan Jenne, Lee Davis, Katie Andrle, and Jessica Wolf

Nevada Division of State Lands: Lucy Wong, Traci Adams, and Kara Binning

One Truckee River: Sonia Folson

U.S. Forest Service: Brian Hansen

Trail Advocate: Kevin Joell, Sierra Trail Works

City of Reno: Jaime Shroeder

NV Energy: Kathy Lambert

Steamboat Canal and Irrigation Company

Truckee Meadows Water Authority: Heather Edmunson, Brent Eisert and Chris Hires

Consultant Team:

Design Workshop, Inc.

Cardno

Carcione and Canepa Recreation Access Plan



